

Naval Facilities Engineering Systems Command Washington Washington, D.C.

Final

Site Management Plan 2023 Update

Naval Air Station Patuxent River St. Mary's County, Maryland

October 2023



Naval Facilities Engineering Systems Command Washington Washington, D.C.

Final

Site Management Plan 2023 Update

Naval Air Station Patuxent River St. Mary's County, Maryland

October 2023

Prepared for NAVFAC Washington by CH2M Herndon, Virginia Contract N62470-16-D-9000 CTO 5208



Contents

 1.1 Purpose	1-2 1-3 1-3 1-4 1-5 1-5 1-6 1-7
 Facility History Federal Facility Agreement. Site Planning and Investigation Management. Site Planning and Investigation Management. History and Status of ER Program Investigations History and Status of ER Program Investigations Remedial/Removal Action and Construction Five-Year Reviews Sites Closed under the ER Program . 	1-3 1-3 1-4 1-5 1-5 1-6 1-7
 Federal Facility Agreement	1-3 1-4 1-5 1-5 1-6 1-7
 Site Planning and Investigation Management	1-4 1-5 1-5 1-6 1-7
 History and Status of ER Program Investigations Remedial/Removal Action and Construction Five-Year Reviews Sites Closed under the ER Program 	1-5 1-5 1-6 1-7
 Remedial/Removal Action and Construction Five-Year Reviews Sites Closed under the ER Program 	1-5 1-6 1-7
 Five-Year Reviews Sites Closed under the ER Program 	1-6 1-7
1.9 Sites Closed under the ER Program	1-7
1.10 Munitions Response Program	1-7
1.11 Emerging Contaminants	
1.12 Dioxins	1-8
2 Active Sites	2-1
2.1 Site Descriptions	2-1
2.1.1 Site 9—Former Drum Disposal Area	2-1
2.1.2 Site 21—Sludge Drying Beds	2-2
2.1.3 Site 23—DPDO Salvage and Recycling Center (includes former Site 42)	2-3
2.1.4 Site 34–Drum Disposal Area	2-4
2.1.5 Site 55–Former Hazardous Waste Storage Hut	2-5
2.1.6 Site 56–Hazardous Waste UST	2-6
3 Remedy In Place Sites	3-1
3.1 Site Descriptions	3-1
3.1.1 Site 1—Fishing Point Landfill	3-1
3.1.2 Site 6 OU-1—Bohneyard	3-3
3.1.3 Site 11—Former Sanitary Landfill	3-5
3.1.4 Site 12—Landfill Behind Rifle Range	3-8
3.1.5 Site 17—Pesticide Control Shop Building 841	3-9
3.1.6 Site 31-Tire Shop Building 307	3-12
3.1.7 Site 39–Waste PCE Storage Area Building 503	3-13
4 Munitions Response Sites	4-1
4.1 Site Descriptions	
4.1.1 UXO-01—Historical Munitions Disposal Area (Strike Beach)	
4.1.2 UXO-02—Former Pistol Range (OU-1)/Former Skeet Ranges (OU-2)	4-3
4.1.3 UXO-03—Former Water Ranges	
4.1.4 UXO-04—Solomons Complex Water Ranges	
5 Site Management Schedules	
6 References	

Appendices

- A Summaries of Closed Sites
- B Regulatory Correspondence

Tables

1 ER Sites Relative Risk Rank and Schedule Summary

Figures

- 1 Naval Air Station Patuxent River and Webster Field US Naval Reservation
- 2 Active and Remedy In Place Sites
- 3 Response Complete, No Further Action, and Closed Sites
- 4 MR Sites UXO-01 and UXO-02
- 5 UXO-03 Former Water Ranges
- 6 UXO-04 Solomons Complex Water Ranges

Acronyms and Abbreviations

ACM	Asbestos Containing Material
AFFF	Aqueous Film Forming Foams
AGC	Advanced Geophysical Classification
AIMD	Aircraft Intermediate Maintenance Department
AWQC	Ambient Water Quality Criteria
ATSDR	Agency for Toxic Substances and Disease Registry
BTVs	Background Threshold Values
CCR	Construction Closeout Report
CERCLA	Comprehensive Environmental Response, Compensation, and Liability Act
CFR	Code of Federal Regulations
CLEAN	Comprehensive Long-Term Environmental Action—Navy
DDD	4,4'-dichlorodiphenyldichloroethane
DDE	4,4'-dichlorodiphenyldichloroethylene
DDT	4,4'-dichlorodiphenyltrichloroethane
DE	Desktop Evaluation
DGM	Digital Geophysical Mapping
Dioxins	Polychlorinated Dibenzodioxins
DoD	Department of Defense
DDESB	Department of Defense Explosive Safety Board
DPDO	Defense Property Disposal Office
DRMO	Defense Reutilization Management Office
EE/CA	Engineering Evaluation and Cost Analysis
EPA	United States Environmental Protection Agency
ER	Environmental Restoration
ER,N	Environmental Restoration, Navy
ESD	Explanation of Significant Differences
ESI	Expanded Site Inspection
ESS	Explosive Safety Submittal
FFA	Federal Facility Agreement
FFS	Focused Feasibility Study
FS	Feasibility Study
FY	Fiscal year
IAS	Initial Assessment Study
ICs	Institutional Controls
IRA	Interim Removal Action
IRI	Interim Remedial Investigation
LCS	Leachate Collection System
LNAPL	Light Non Aqueous Phase Liquid
LUC	Land Use Control
LTM	Long-term Monitoring
MC	Munitions Constituents
MCL	Maximum Contaminant Level
MDE	Maryland Department of the Environment
MEC	Munitions and Explosives of Concern

METCOM mg/kg	St. Mary's County Metropolitan Commission milligrams per kilogram
MPPEH	Material Potentially Presenting an Explosive Hazard
NACIP NAS NAVFAC NMWTS NOSSA NPL NSWC NTCRA	Naval Assessment and Control of Installation Pollutants Naval Air Station Naval Facilities Engineering Command U.S. Naval Mine Warfare Test Station Naval Ordnance Safety and Security Activity National Priorities List Naval Surface Weapons Center Non-time Critical Removal Action
OU	Operable Unit
PA/SI PAHs PCB PFAS PCE PFOS PFOA POL PRAP ppm	Preliminary Assessment/Site Inspection Polycyclic aromatic hydrocarbons Polychlorinated biphenyl Per- and Polyfluoroalkyl Substances Tetrachloroethene Perfluorooctanesulfonic acid Perfluorooctanoic acid Petroleum-oil lubricant Proposed Remedial Action Plan parts per million
QAPP	Quality Assurance Project Plan
RA RACR RAOs RCRA RD RFA RfD RI RI/FS ROD	Remedial Action Remedial Action Completion Report Remedial Action Objectives Resource Conservation and Recovery Act Remedial Design RCRA Facility Assessment Oral Reference Dose Remedial Investigation Remedial Investigation/Feasibility Study Record of Decision
SARA SI SMP SSI SWOD SVOC	Superfund Amendment and Reauthorization Act Site Inspection Site Management Plan Site Screening Investigation Solid Waste Operations Division Semivolatile Organic Compound
μg/kg UST UU/UE VOCs	micrograms per kilogram Underground Storage Tank Unlimited Use/Unrestricted Exposure Volatile Organic Compounds

Introduction

1.1 Purpose

Naval Air Station (NAS) Patuxent River, located in St. Mary's County, Maryland (Figures 1 and 2), was proposed for the National Priorities List (NPL) on January 18, 1994, and was formally placed on the NPL on June 30, 1994. The U.S. Environmental Protection Agency (EPA) Identification Number is MD7170024536. The purpose of this update to the Site Management Plan (SMP) is to:

- Summarize the status of previous and current environmental investigations for Environmental Restoration (ER) Program¹ sites identified at NAS Patuxent River to be addressed under the Comprehensive Environmental Response, Compensation, and Liability Act (CERCLA);
- Present decisions made during the project planning and site prioritization process for NAS Patuxent River and identify environmental activities for the upcoming fiscal year (i.e., Fiscal Year (FY) 2024); and
- Provide schedule projections for future fiscal years (i.e., FY 2024 and beyond) for anticipated long-term environmental management at the facility in accordance with the Department of the Navy (Navy) ER Program.

The ER Program for NAS Patuxent River is managed by Naval Facilities Engineering Command (NAVFAC) Washington. This SMP is a management tool to plan, review, and set priorities for response actions at sites covered under the plan. The 46 original ER sites, as outlined in the Federal Facility Agreement (FFA) plus three additional sites (i.e., Sites 54, 55, and 56) added to the ER Program are listed in Table 1, and the location of each site is shown in Figure 2.

The SMP is organized as follows:

- Section 1—Introduction presents a description of the station and a brief synopsis of the environmental history of the facility;
- Section 2—Active Sites provides a brief description for each of the current ER Program sites, including the
 relative risk ranking and programmed schedule, site location and history, actions completed, and current
 status;
- Section 3—Remedy In Place Sites provides a brief description for each of the ER Program sites that have a remedy in place;
- Section 4—Munitions Response Sites provides a brief description for each of the MR sites and current status;
- Section 5—Site Management Schedules presents the NAS Patuxent River Tier I Partnering Team Goals (June 2023 to September 2023 and FY 2024 and the out year 2025);
- Section 6—References lists the various references used to prepare the SMP;
- Appendix A—Summaries of Closed Sites; and
- Appendix B—Regulatory Correspondence

Figures and tables referenced in the text are presented at the end of the report. The dates presented in this document are calendar year unless indicated otherwise (i.e., FY).

This document presents the status of the ER sites and anticipated schedule as of June 2023 through 2025. As a result of progress on the ER Program, as well as ongoing operations at the station, the information presented

¹ The ER Program was formerly known as the Installation Restoration (IR) Program 231005120804_7DCB8FB5

about the ER sites will change over time. The information presented in this document will be updated or revised as appropriate during the next SMP update.

1.2 Facility Description

NAS Patuxent River is located in St. Mary's County, Maryland, approximately 65 miles southeast of Washington, D.C. The facility encompasses approximately 7,900 acres, including both the primary NAS parcel at the confluence of the Patuxent River and the Chesapeake Bay, and Webster Field Annex, an outlying parcel located in St. Inigoes, Maryland, approximately eight miles south of the NAS (Figure 1). There are no ER sites at Webster Field Annex to be addressed under CERCLA. NAS Patuxent River is surrounded by a security fence and routinely patrolled, and access to the facility is through three manned security gates along or just off of Maryland State Highway Route 235.

NAS Patuxent River is bounded on the north, east, and southeast by more than 11.7 miles of shoreline, ranging from sandy beaches to tidal marshes. State Highway Route 235 and the town of Lexington Park, an unincorporated community, border the station to the west and southwest. The station has three seaplane basins, five man-made freshwater ponds, and three tidal creeks.

The station is located within the Patuxent River watershed. Most of the streams that drain NAS Patuxent River are intermittent and originate northwest of State Highway Route 235. Streams that originate on the facility remain within the facility boundaries and discharge into man-made ponds, the Patuxent River, or the Chesapeake Bay. A few small intermittent streams discharge primarily to Harper Creek, Pearson Creek, or Goose Creek. Harper Creek and Pearson Creek discharge directly into the Patuxent River, which is estuarine in the vicinity of the facility. Goose Creek discharges directly into the Chesapeake Bay. Pine Hill Run also discharges to the Chesapeake Bay. Man-made structures, such as aircraft runways and the stormwater drainage system, affect surface water flow and precipitation runoff. The stormwater drainage system consists of concrete storm sewers that receive groundwater seepage and surface water from a network of shallow roadside ditches, culverts, sub-drains, storm sewers and associated laterals, and natural streams. Discharge points for the stormwater drainage system include ponds, the Patuxent River, and the Chesapeake Bay.

Five man-made ponds (Ponds 1 through 5 on Figure 2) located throughout the facility are used for recreational fishing and are periodically stocked. Saltwater fishing occurs along the northern shoreline and seaplane basin walls.

Groundwater beneath the facility occurs in four principal aquifers, specifically a shallow unconfined water-table aquifer (within Upland and Lowland deposits) and three deeper confined aquifers (Piney Point-Nanjemoy, Aquia and Patapsco aquifers). The Piney Point-Nanjemoy aquifer is a major source of potable water for residential users in southern Maryland. The Aquia aquifer, which is deeper than the Piney Point-Nanjemoy, is the principle source of potable and industrial water for both NAS Patuxent River and local public water suppliers. NAS Patuxent River has also drilled two water supply wells (one each at the NAS and Webster Field Annex) into the Patapsco aquifer, which is deeper than the Aquia aquifer. The Patapsco aquifer production wells have replaced some of the groundwater being withdrawn from the Aquia aquifer, thus reducing the overall regional groundwater demand on the Aquia aquifer.

Ponds and streams in the area serve as local discharge points for groundwater, resulting in local variations in the groundwater flow direction throughout the station. The groundwater elevation of the water table beneath the facility ranges from sea level along the coastal areas to approximately 80 feet above mean sea level in the southwestern portion of the facility.

Several broad wetland cover types have been identified at the station. These include forested wetlands, scrub/shrub wetlands, saline marshes, freshwater tidal marshes, nontidal marshes, and open water/emergent wetlands. Five types of forests have been identified and include uplands hardwoods, upland pine, bottomland pine, bottomland hardwood, and mixed forest. Approximately 37 percent of NAS Patuxent River is forested, with

mature upland hardwoods and mixed pine/hardwood stands being the most common. Shrubs and young trees cover approximately 11 percent of NAS Patuxent River.

Freshwater and saltwater marshes and open water habitats cover a little less than 9 percent of NAS Patuxent River. Principal estuaries and associated wet marshes are located at the confluence of the Patuxent River with Harper and Pearson Creeks, and at the confluence of the Chesapeake Bay with Goose Creek and Pine Hill Run.

Animals common to the facility include white-tailed deer, gray squirrels, rabbits, gray and red foxes, raccoons, woodchucks, quail, doves, woodcocks, various songbirds, and raptors. The facility has designated areas for seasonal hunting, and has a wildlife management program. One species listed by the U.S. Department of the Interior Fish and Wildlife Service as being endangered, specifically the Shortnose Sturgeon (*Acipenser brevirostrum*) has been observed in the area. One federally threatened species, the Northern Beach Tiger Beetle (*Cicindela dorsalis dorsalis*), has been observed in the sandy portions of Cedar Point Beach and Hog Island. The Eastern Narrow-mouthed Toad (*Gastrophuyne carelinensis*), which is considered endangered by the State of Maryland, was reported once in the 1980s as a possible single individual vocalizing near the edge of the upper antenna fields in the southwest corner of the station. While there are suitable breeding pools located there, no specimens were ever collected, and no subsequent observations were ever reported – despite several attempts. Species occurring at the facility that have been designated by the State of Maryland as 'of special concern' include the great blue heron, the red-shouldered hawk, the osprey, and the eastern bluebird.

1.3 Facility History

NAS Patuxent River was commissioned on April 1, 1943, in an effort to centralize widely dispersed air testing facilities that had been established prior to World War II. This consolidation effort was swift, and the farming operations at Cedar Point, Maryland, were replaced by flight test operations within a year after ground breaking for construction in 1942. The U.S. Naval Test Pilot School was established in 1958. In 1975, the Naval Air Test Center began to assume its role as the principal site for Naval Air Systems Command development testing. Test facilities were upgraded in the late 1970s, with some of the largest construction appropriations in the history of the base.

As a recipient activity during three successive rounds of base realignment and closure in the 1990s, NAS Patuxent River became the fastest-growing installation in the Department of Defense (DoD). Patuxent River gained workers from the Naval Air Warfare Center, Aircraft Division sites at Trenton, New Jersey, and Warminster, Pennsylvania, and the Naval Air Systems Command headquarters was relocated to the station from Arlington, Virginia. This growth resulted in a large investment in new and renovated facilities and infrastructure at NAS Patuxent River. In addition to construction investments, the station obtained Webster Field Annex for use as an outlying airfield. As a result of the consolidation that occurred throughout the 1990s, the Naval Aviation Systems Team at NAS Patuxent River now hosts the full spectrum of acquisition management, research and development capabilities, air and ground testing and evaluation, aircraft logistics, and maintenance management for naval aviation.

1.4 Federal Facility Agreement

NAS Patuxent River was proposed for the NPL on January 18, 1994, and was placed on the NPL on June 30, 1994. On December 9, 2000, the Navy and EPA Region III signed an FFA, III-FCA-CERC-017, which outlines the scope of efforts for remedial activities at NAS Patuxent River. In accordance with the FFA, §11.5, the Navy shall submit an Amendment or an update to the SMP on an annual basis.

The Navy, EPA, and the Maryland Department of the Environment (MDE) agree to meet regularly to discuss project schedules, proposed budgets, milestones, including Near Term, Out Year, and Project End Dates. In the case of a budget shortfall, the Navy, EPA and MDE agree to follow the procedures for re-scoping and rescheduling of activities that do not cause Near Term Milestones or Out Year Milestones to be missed or to cause implementation of cost-saving measures. Moreover, the Navy, EPA and MDE agree to document modifications to Milestones due to budget shortfalls in accordance with the FFA §12.6, and to include a statement in the SMP documenting any changes agreed to by the Parties at any meetings, as required by the FFA.

1.5 Site Planning and Investigation Management

Under the FFA, the Navy and EPA have the flexibility to designate an operable unit (OU) to subdivide a site depending on the complexity of the site or the need to address portions of a site (e.g., different environmental media) independently. Therefore, the number of sites and OUs pertaining to each site are subject to change from year to year. In accordance with Navy Guidance (March 2006), NAVFAC Washington has divided some ER sites into OUs to facilitate remediation of the sites and achievement of key milestones associated with site closeout, such as 'Remedy In Place' or 'Response Complete' (Table 1). Sites/OUs that have not reached either of these two milestones are considered active sites in various phases of investigation or remediation.

Sites/OUs with a 'Remedy In Place' designation have a completed long term remedy in place and the remedy is operating as planned to meet project remedial action objectives (RAOs) in future, or have a short-term remedy that has been successfully implemented and the final documentation has been completed (Department of the Navy, 2006). Currently, eight sites/OUs at NAS Patuxent River have a 'Remedy In Place" as identified below and on Figure 2:

- Site 1: OU-1
- Site 6: OU-1
- Site 11: OU-1 and OU-2
- Site 12: OU-1
- Site 17: OU-1
- Site 31
- Site 39

Sites/OUs with a 'Response Complete' designation have either met the remedial action objectives and the operation, maintenance, and monitoring actions for the remediation system and the site has achieved cleanup goals specified in the applicable ROD, or have been closed based on information presented in a decision document (Department of the Navy, 2006) referred to in the FFA as a Desktop Evaluation. At present, 45 sites/OUs at NAS Patuxent River have achieved the status of Response Complete, No Further Action, or Closed as listed on Figure 3.

Sites/OUs that are considered to be 'Active' are sites/OUs currently under investigation, awaiting investigation to begin, or have an interim action or remedial action in progress. These sites/OUs can be at various phases within the site closeout process in accordance with CERCLA requirements. Currently, eight sites/OUs at NAS Patuxent River are considered to be Active (Sites 9 OU-1 and OU-2, 21, 23, 34 OU-1 and OU-2, 55, and 56) and four munition response sites, as listed on Figures 4, 5, and 6.

All of the original sites/OUs as defined in the FFA were previously given an overall risk ranking (Table 1) by NAVFAC Washington using the DoD Relative Risk Site Evaluation program. This tool was used to evaluate the relative risk posed by a site in relation to other sites at NAS Patuxent River. Sites were grouped into "high," "medium," and "low" categories based on an initial evaluation of hazardous substances that could have been released from these sites and a qualitative evaluation of pathways and potential human and ecological receptors. The relative risk rankings cannot be used to compare sites between installations, nor to show a quantitative risk estimate as is developed during Remedial Investigation/Feasibility Study (RI/FS) investigations. The relative risk site evaluation is intended by DoD as a methodology to evaluate the relative risks posed by sites, but is not intended to replace a more formal human health or ecological risk assessment. The ranks shown in Table 1 are subject to change as new information becomes available.

The relative risk rank is developed on the basis of three factors: the contaminant hazard factor, the migration potential factor, and the receptor factor. The contaminant hazard factor is developed as a composite score for all contaminants on site, using the ratio of the maximum concentration of a given contaminant detected in the environment to a risk-based comparison value for that contaminant in that medium. The migration potential factor is a qualitative factor, determined by using available site information on potential contaminant migration

pathways. The receptor factor provides information about potential present or future receptors for each site that could be exposed to potential contaminants.

At present, there are five "High" and two "Medium" ranked sites/OUs still active at NAS Patuxent River. There are no "Low" ranked sites/OUs. The Navy utilizes these rankings to guide efforts for investigation and remediation of the sites/OUs on a "worst first" basis. Where possible, the schedules presented in this document have been set to reflect these goals; however, certain factors such as presumed versus actual site conditions, yearly funding constraints, and other unforeseen issues have and will continue to impact these schedules. The NAS Patuxent River Tier I Partnering Team meets regularly to review and adjust the site schedules for these changing conditions.

1.6 History and Status of ER Program Investigations

A variety of facility-wide, multi-site, and single-site environmental investigations have been conducted at NAS Patuxent River in the past to identify and assess the presence of contaminants in areas of potential concern. Numerous investigations are underway or are anticipated to begin during FY 2023. These past and current investigations are summarized in Table 1 and in the discussion for each ER Site description in Sections 2 and 3 under the subheading Actions Performed.

In October 2008, the facility-wide background study for surface and subsurface soil was completed. The study identified constituents derived from natural or anthropogenic sources not related to activities conducted at ER sites, and estimated concentration of metals, polycyclic aromatic hydrocarbons (PAHs), and pesticides that represent background or ambient conditions throughout NAS Patuxent River. The background threshold values (BTVs) established in the study for detected constituents will be used to support risk management decisions for ER sites at the base. Specifically, the BTVs will be compared to concentrations of constituents detected in surface and subsurface soil samples for the remaining ER sites that have not yet been closed or remediated. Results of these comparisons will be used to determine whether the constituents are attributable to natural or anthropogenic conditions when the constituents are identified as contributing to human health and/or ecological risk.

1.7 Remedial/Removal Action and Construction

Remedial/removal actions and construction has been completed for several ER sites/OUs. The following table
summarizes the sites/OUs where remedial action and construction have occurred, and the current status.

Site	Remedial/ Removal Action Start Date	Remedial/ Removal Action End Date	RACR Date	Comments
UXO-01	10/3/18	11/30/18		IRA complete
UXO-02 OU-1	4/20/21	8/13/21		IRA complete
Sites 1/12 OU-1 4/3/00		10/31/01	9/21/11	RA complete, LTM in progress
Sites 1/12 OU-2	9/27/07	5/9/08	TBD	RA complete
Site 3	October 2012	June 2014		IRA complete
Site 6 OU-1	10/18/99	5/10/01	4/16/12	RA complete
Site 6 OU-2	3/31/08	5/30/08	4/16/12	IRA complete
Site 11 OU-1	6/25/96	3/3/97	9/7/11	RA complete
Site 11 OU-2	4/25/11	4/28/11	9/7/11	RA complete, LTM in progress
Site 17 OU-1	11/22/98	10/31/01	6/21/11	RA complete
Site 17 OU-2 2/11/09		September 2009	Sept 2016	RA and Fish Risk complete

Site	Remedial/ Removal Action Start Date	Remedial/ Removal Action End Date	RACR Date	Comments		
Site 4 (OU-3)	7/21/03	12/10/04		IRA complete		
Site 4 (OU-1)	Site 4 (OU-1) 10/10/11			IRA Complete		
Site 5 (OU-5)	4/25/11 and 12/5/11	8/22/12		IRA Complete		
Site 21	July 2018	December 2018		IRA Complete		
Site 23	September 2021	June 2022		IRA Complete		
Site 28	5/6/14	6/29/16	Sept 2016	RA complete		
Site 31 – Soil	5/8/07, 7/17/17	12/20/08, September 2017		Second RA for cadmium in soil completed		
Site 31 - Groundwater	7/17/17	9/12/17	Dec 2019	Remedy in place, LTM in progress		
Site 34	10/6/97	January 1998		IRA complete, RI in progress		
Site 39	8/10/09 and 2/3/14	8/20/09 and 2/28/14	TBD	Remedy in place, LTM in progress		
Sites 48, 49 and 50	3/1/05	4/1/05		IRA completed		
Site 55 2/22/17		5/20/2017		IRA completed		

Notes:

TBD – To be determined

"---" = Not necessary since no waste or risk left in place

1.8 Five-Year Reviews

Code of Federal Regulations (CFR) Section 121 of CERCLA, as amended by the Superfund Amendments and Reauthorization Act of 1986 (SARA), requires that a remedial action be subject to a five-year review if the action results in any hazardous substances, pollutants, or contaminants remaining at a site. The National Oil and Hazardous Substances Pollution Contingency Plan further requires that remedial actions resulting in any hazardous substances, pollutants, or contaminants remaining at a site exceeding concentrations that allow for unlimited use and unrestricted exposure (UU/UE) be reviewed every five years to ensure protection of human health and the environment. The five-year review requirement applies to all remedial actions selected under CERCLA Section 121. Therefore, sites/OUs with CERCLA remedial actions may be subject to a five-year review. Consistent with Executive Order 12580, other Federal agencies are responsible for ensuring that five-year reviews are conducted at sites/OUs where five-year reviews are required or appropriate.

Five-Year Reviews are required for the ER sites/OUs where remedies and remedial actions resulted in hazardous substances, pollutants, or contaminants exceeding concentrations that allow for UU/UE, and for which there is a Record of Decision (ROD) or Decision Document in place. The first Five-Year Review for NAS Patuxent River was conducted for Site 11 OU-1 in 2001. The second and third Five-Year Reviews were completed in December 2003 and December 2008, respectively.

To simplify the management of the Five-Year Review process at NAS Patuxent River, the second Five-Year Review in 2003 was conducted base-wide for all ER sites/OUs. This approach, which will apply to future Five-Year Reviews as well, resulted in some sites/OUs being reviewed in less than five years (i.e., Site 11 OU-1, which was completed in July 2001, Site 6 OU-1 in October 2004, and Sites 1/12 OU-1 by April 2005); however, as a result of this initial base-wide review, all the sites/OUs are on the same five-year review cycle.

The fourth and fifth Five-Year Reviews were completed on April 25, 2014 and April 23, 2019, respectively. These two Five-Year Reviews in 2014 and 2019, were similar in evaluating the effectiveness of the remedies in place at those sites presented in Table 1, and determined whether the remedies continue to be protective of human health and the environment in accordance with the requirements set forth in the RODs. Those sites/OUs that had responses completed (Table 1) since 2014 were included in the 2019 Five-Year Review. The next or sixth Five-Year Review is due to be signed in April 2024.

Restrictions on land use at the ER sites/OUs on the NAS are in place as part of the base planning process. For each of these sites/OUs, the Five-Year Review identified the schedule for formal documentation of any Land Use Control (LUC) and other institutional controls that have been implemented at these sites/OUs. In 2007, LUCs were formally documented for Sites 1/12, 6, 11, 17 and 39 and in 2018 for Site 31. The LUC Remedial Design (RD) for Site 39 was amended in November 2015 to include the vapor intrusion (VI) risk. The LUC RD documentation consists of a LUC implementation plan which addresses LUC implementation and enforcement.

The performance objectives for the LUC components of the remedies implemented for Sites 1, 6, 11, 12, 17, 31, and 39 are included in the LUC discussion of the site description for each of these sites in Sections 3.1.1, 3.1.2, 3.1.3, 3.1.4, 3.1.5, 3.1.6, and 3.1.7, respectively.

1.9 Sites Closed under the ER Program

Since 2002, 45 sites/OUs have achieved Response Complete, No Further Action, or have been removed from the ER Program. These sites/OUs have achieved this status as documented by one of three types of decision documents: 1) Desktop Evaluations; 2) Site Inspections; and 3) No Action or No Further Action RODs. Figure 3 presents the location and site name of all sites removed from the ER Program at NAS Patuxent River and the decision documents used to document site closure. Additionally, because NAS Patuxent River in its entirety is designated as the NPL site under CERCLA, all individual ER sites to date that have been removed from the ER Program without a ROD will be included in a future ROD to document completion of the CERCLA process for NAS Patuxent River.

1.10 Munitions Response Program

Beginning in 2008, the Navy started to evaluate munitions response (MR) sites at NAS Patuxent River starting with Preliminary Assessments (PAs) and initial rankings of sites for the MR Program (MRP). There are currently three MR sites associated with NAS Patuxent River: Historical Munitions Disposal Area (UXO-01), Former Pistol/Skeet Ranges (UXO-02), and Former Water Ranges (UXO-03). There is one MR site associated with NRC Solomons: Solomons Complex Former Water Ranges (UXO-04). According to the FFA, the Historical Munitions Disposal Area (UXO-01) is also known as SWMU 51 – Site 10 Ordnance Disposal at Strike Area and the Former Pistol/Skeet Range (UXO-02) is also knows as AOC 5 – Former Pistol Range and Rifle Range. An initial Munitions Response PA was completed by Tetra Tech in January 2012 and summarizes the history of munitions used at these ranges. The PA further provides information for Navy to differentiate MR sites that may not require further munitions response actions and to determine if an imminent hazard from munitions or munitions constituents (MC) to human health or the environment is present and warrants an accelerated response action. The Navy completed the Expanded PA for the Solomons Complex Water Ranges under UXO-04 in November 2013 (CH2M HILL, 2013a) and completed an SI for the NAS Patuxent River Former Water Ranges (CH2M HILL, 2016) under UXO-003. Currently, an SI for the Solomons Complex Water Ranges under UXO-04 is in progress.

Site inspections (SI) for Historical Munitions Disposal Area, Former Pistol/Skeet Ranges, and Former Water Ranges have been completed following the expanded PAs. The SI is not intended to provide definitive identification of the types or number of potential Munitions and Explosives of Concern (MEC) items, nor is it intended as a full-scale study of the nature and extent of contamination or explosives hazards. The SI for UXO-04 will be used to confirm or deny the presence of anomalies that may be indicative of large amounts of MEC at the underwater sites. As necessary, a remedial investigation will be performed consisting of sampling and other field data to determine if a

response action or additional investigation is appropriate. Section 4 provides a brief description for each of the three MR sites and current status.

1.11 Emerging Contaminants

In its letters of acceptance of the past two Five-Year Reviews in 2014 and 2019, EPA recommended that the Navy sample for perfluorooctanesulfonic acid (PFOS) and perfluorooctanoic acid (PFOA) at Site 14 - Old Firefighting Burn Pad, Site 41 - Fire Fighting Burn Pad, and Site 56 - Abandoned Hazardous Waste UST (part of Site 6) due to previous activities that may have caused a release of these contaminants into groundwater (USEPA, 2014). Sites 14 and 41 were part of the Final Preliminary Assessment (PA) Report completed in July 2018 by the Navy and included in the Basewide Uniform Federal Policy-Sampling and Analysis Plan (UFP-SAP) for the follow-on Site Inspections (SIs) for Per- and Polyfluoroalkyl Substances (PFAS) at NAS Patuxent River. This Basewide UFP-SAP includes 16 sites for known or suspected PFAS releases. PFAS sampling at all of the sites in the PA and for the SIs was completed in July through November 2020. Results of the SI sampling were summarized for EPA, MDE and community members during the April 28, 2021 Restoration Advisory Board meeting. The final SI reports for all 16 sites was reviewed by the Navy, EPA, and MDE and completed in April 2022. Currently, the planning and work plan preparation for the RIs for the 16 sites is underway. PFAS soil and groundwater sampling at Site 56 was completed in March 2020 as part of the RI for the former hazardous waste storage tank. RI results showed low parts per trillion concentrations of PFAS in groundwater at Site 56 below the lifetime health advisory for PFOS and PFOA and below the USEPA regional screening level for PFBS.

Upon review of the RI and historical evidence of a previously buried container labeled "fire extinguishing material" at Site 34 – Drum Disposal Area, Site 34 groundwater was sampled for PFAS and concentrations were detected. The NAS Patuxent River Partnering Team determined that additional PFAS sampling in all site media was necessary. A UFP-SAP was completed after reviews by EPA and MDE for additional PFAS characterization at Site 34. The initial phase of sampling was completed in July 2022 followed by well installation in February 2023. Additional groundwater sampling for PFAS at Site 34 is anticipated in 2024. PFAS sampling at Sites 1/12 (former landfill) and 11 (former landfill) was completed in September 2021 and the SI report for this PFAS sampling was reviewed by EPA and MDE and finalized in June 2023. As part of the Five-Year Review process for the landfills, additional PFAS sampling was performed with the long-term monitoring at Sites 1/12 and 11. This sampling was completed in February 2023 and reported in the Draft Semiannual Post-Closure Monitoring Reports (CH2M, 2023a and 2023b).

At this time, the Navy has published guidance regarding PFAS. The Navy is currently using the guidance to investigate where PFAS may have been used in the past, including sites where aqueous film forming foams (AFFF) was a possible release source.

1.12 Dioxins

As mentioned previously, EPA recommended that the Navy consider sampling for polychlorinated dibenzodioxins (dioxins) at Site 1 Fishing Point Landfill, Site 4 - Hermanville Disposal Site (Area 4C Trenches), and Site 41 - Firefighting Burn Pad due to previous activities that may have caused a release of dioxin (USEPA, 2014). EPA lowered the integrated risk information system (IRIS) level for dioxin in February 2012. The new oral reference dose (RfD) is 0.7 picograms per kilogram, the Navy is reviewing the conceptual site model of the noted sites to determine whether or not activities occurred that may have led to the release of these emerging contaminants.

Active Sites

2.1 Site Descriptions

2.1.1 Site 9—Former Drum Disposal Area

Site No.	OU	Relative Risk	Desktop Evaluation	PA/SI	RI/FS	PRAP	ROD	RD	RA	LTM	IRA	Response Complete
9	0U-1	High			2010- 2025	2026	2027	2027	2028	2028		
9	OU-2	High			2010- 2026	2026	2027	TBD	TBD			

2.1.1.1 Site Location

Site 9 is located on the northern embankment of the Supply Pond in the northwestern quadrant of the facility. The Supply Pond (Site 8 in the IAS report) is located between Building 655 and Bohne Road, and discharges via Beaver Pond to the Patuxent River. The site is heavily vegetated with scrub grasses, briars, and young trees.

2.1.1.2 History

Site 9 covers approximately 5 acres and was used for disposal of drums, aluminum pipe, trashcans, sheet metal, and tires. Over 100 drums were disposed at the site. Most of the drums were empty, although some reportedly contained an asphalt-like material. Many of the drums were partially buried.

2.1.1.3 Actions Performed

Site 9 was included in the 1984 IAS conducted at NAS Patuxent River. A confirmation study was not recommended for Site 9 because the materials deposited at this site consisted of construction-derived material (primarily hardened asphaltic materials) that are neither toxic nor mobile.

At the direction of EFA CHES (predecessor to NAVFAC Washington), a limited confirmation study of Site 9 was conducted in April 1984 because of the unknown contents of the drums and the proximity of the site to the Supply Pond. A drum inventory was completed, and two drum samples and seven soil samples were collected at the site. Approximately 180 drums were inventoried at the site. A general cleanup in 1984 removed nearly all surface debris.

Groundwater, surface water, and sediment samples were collected in and near the Supply Pond in June 1988 as part of site characterization activities for the Fuel Farm (formerly ER Site 7). VOCs were detected in groundwater samples, oil/grease and metals were detected in surface water samples, and elevated concentrations of metals were detected in sediment samples.

A site screening investigation was conducted for Site 9 in 1993. VOCs were detected in groundwater samples at concentrations exceeding the respective Federal Maximum Contaminant Level (MCL) for drinking water. Low concentrations of VOCs, SVOCs, pesticides, and metals were detected in soil and sediment samples, and elevated concentrations of metals also were detected in surface water samples.

2.1.1.4 Current Status

Site 9 is currently used as a storm water retention basin. A work plan for the initial phase (Phase I) of the RI was completed in January 2011. Phase I fieldwork and a wetland delineation of Supply Pond were completed in March 2011. A work plan amendment for Phase II of the RI was completed in April 2012. Fieldwork for Phase II was completed in November 2012. A draft RI was finalized in November 2014. In 2015, the NAS Patuxent River Partnering Team agreed to perform additional groundwater characterization and an ecological assessment of

Supply Pond and Stream as part of the Expanded RI for Site 9. The purpose of the proposed Expanded RI is to delineate the chlorinated VOC groundwater plume on the north side of Site 9 and determine the ecological impact of petroleum hydrocarbons to Supply Pond from the former tank leak at the fuel farm located southeast of the Supply Pond. The fieldwork for the Expanded RI was completed in December 2017 and April 2018. Additionally, in October 2017 the NAS Patuxent River Partnering Team agreed to separate Site 9 into operable units based upon site media. Site 9 groundwater media is in OU-1 and Site 9 soil, sediment, and surface water media is in OU-2. Currently, the draft RI report for OU-1 is on hold while new groundwater data is collected to assess the vapor intrusion pathway into Buildings 665 and 2385. A new UFP-SAP is in progress for this additional groundwater characterization. Additionally, the Basewide PFAS SI determined that PFAS compounds are present in the groundwater at Site 9 and comingled with the chlorinated VOCs. The draft OU-2 RI report is in the process of being finalized. A draft Net Environmental Benefit Analysis (NEBA) report was also completed in May 2020 to evaluate remedial alternatives for OU-2 and regulatory review of the report revealed a data gap investigation or pre-FS investigation is necessary for completion of the FS evaluation and report.

Site No.	OU	Relative Risk	Desktop Evaluation	PA/SI	RI/FS	PRAP	ROD	RD	RA	LTM	IRA	Response Complete
21		Medium		2011- 2012	2012- 2024	2025	2026	TBD for GW	TBD for GW		Soil 2018- 2019	

2.1.2 Site 21—Sludge Drying Beds

2.1.2.1 Site Location

Site 21 is east of and behind Building 600, the former wastewater treatment plant located in the south-central portion of the station.

2.1.2.2 History

From the mid-1940s until 1970, eight bays were used to dry sludge generated by the sewage treatment plant. An estimated 300 cubic yards of sewer sludge were generated per year. The dried sludge, consisting of 25 percent solids, was removed annually and disposed at the station landfill in operation at the time disposal occurred.

Site 21 was included in the IAS conducted at NAS Patuxent River in 1984. A confirmation study was not recommended for Site 21 because the sludge had been removed from the site and no evidence of contamination was observed.

Site 21 was included in the RFA conducted at NAS Patuxent River in 1998-99. No documented releases were recorded in the files reviewed as part of the RFA for Site 21. No evidence of a release was observed at the site during the RFA site visit.

2.1.2.3 Current Status

The sludge drying beds at Site 21 were removed. The treatment plant was shut down in 1970 and dismantled in 1986. Since then, the site has been allowed to re-vegetate. The draft RI report was submitted for regulatory review in September 2013. Additionally, mercury soil sampling and geophysical survey was conducted in January 2016 to delineate the extent of subsurface mercury in an area with Light Non Aqueous Phase Liquid (LNAPL) and buried subsurface debris from former wastewater structures. The NAS Patuxent River Partnering Team has agreed a Non-Time Critical Removal Action (NTCRA) should be performed for the source soil in the LNAPL area and the subsurface debris to eliminate potential future risk and help to achieve unrestricted future land use in site media. An EE/CA was completed in Pebruary 2017 and an Action Memorandum was signed in September 2017. The NTCRA begin in July 2018 and was completed in December 2018. Three rounds of additional groundwater sampling were completed to assess conditions after the NTCRA. The RI report was revised for information on the NTCRA and the additional groundwater sampling and revised risk assessment. Comments were received by EPA and MDE on the revised draft RI report. Currently, a UFP-SAP is being prepared and additional well installations need to be completed at previous well

locations along with additional groundwater sampling to confirm the presence or absence of COCs found during the initial RI in 2013. The RI may or may not be followed by a FS depending on groundwater sampling results, then a PRAP, and ROD.

Site No.	OU	Relative Risk	Desktop Evaluation	PA/SI	RI/FS	PRAP	ROD	RD	RA	LTM	IRA	Response Complete
23		Medium			2011- 2024	2025	2026				Soil in 2021- 2022	

2.1.3 Site 23—DPDO Salvage and Recycling Center (includes former Site 42)

2.1.3.1 Site Location

Site 23 is located on the western side of Building 604, approximately 220 feet east of the West Patuxent River seaplane basin and 400 feet south of the Patuxent River, in the northwestern quadrant of the station. A shallow stream runs into the Patuxent River west of the site. A fence restricts access to the site.

2.1.3.2 History

Site 23 has had two distinctly different uses, first as a coal storage area, then as a salvage yard. The site was most likely used for storage of coal from the 1940s until the late 1950s. Subsequently, the area was used between 1961 and 1998 as a salvage yard. Wastes stored at the site included excess and waste chemicals, electronic equipment, cars, tires, aircraft parts, medical equipment, kitchen equipment, machinery, electrical control panels, trailers, oil, shell casings, printed circuit boards, plastic-coated wire, cable, file cabinets, and automobile batteries. Liquids spilled at the site may have included POL products, solvents, paints, and sulfuric acid. The site was covered with asphalt in 1971.

2.1.3.3 Actions Performed

Site 23 was included in the 1984 IAS conducted at NAS Patuxent River. A confirmation study was recommended for Site 23 because of the potential for contaminants to migrate via groundwater or surface water into the Patuxent River.

A NACIP Program confirmation study was conducted at Site 23 between 1985 and 1987. Low concentrations of lead were detected in two of the soil samples. VOCs and zinc were detected in groundwater at concentrations slightly exceeding detection limits. Additional sampling was recommended for Site 23 to confirm that no hazard to human health or the environment was present.

Site 23 was included in the RFA conducted at NAS Patuxent River in 1988-89. Soil staining and stressed vegetation were observed along much of the perimeter of the site during the RFA site visit. The asphalt pavement covering the site was severely cracked and stained in several areas. A groundwater sample was collected from the on-site monitoring well during IRI activities in September 1991. Neither VOCs nor trace metals were detected in the groundwater sample.

2.1.3.4 Current Status

The DPDO Salvage Yard was closed in 1998, and a recycling operation called the Defense Reutilization Management Office (DRMO) now occupies Site 23. Portions of the yard where asphalt pavement had deteriorated have been repaved. As Site 23 covers the entire area associated with Site 42, the concerns for Site 42 have been incorporated into Site 23 for investigation purposes. The RI fieldwork was completed in August 2012 and the Final RI report was submitted in November 2014. The NAS Patuxent River Partnering Team agreed the RI has data gaps in specific areas of the site for human health COCs and ecological COPCs. A final UFP-SAP for additional investigation as part of an Expanded RI was completed in September 2019 and the fieldwork was completed in December 2019. The Final EE/CA for the proposed NTCRA for soil was completed in in March 2021 followed by a 30-day public comment period. The action memorandum for the NTCRA was signed by the Navy on April 23, 2021. The NTCRA was started in September 2021 and was completed in June 2022. Following the NTCRA, the data from the November 2014 RI was reviewed and discussed by the Partnering Team. Currently, a UFP-SAP is being prepared for additional groundwater sampling to confirm the presence or absence of groundwater COCs found during the initial RI sampling in 2011. The RI may or may not be followed by a FS depending on groundwater sampling results, then a PRAP, and ROD.

Ζ. Ι	+ 510	5 34-DI	un Dispo	isal Alt	ca				
Site No.	OU	Relative Risk	Desktop Evaluation	PA/SI	RI/FS	PRAP	ROD	RD	RA
34	0U-1	High			2010-2024	2025	2026		

2020-2025

2.1.4 Site 34–Drum Disposal Area

2.1.4.1 Site Location

High

Site 34 is located adjacent to what was known as the "Current Landfill" and Site 11, the Former Sanitary Landfill, on the southern portion of the station. An undeveloped hardwood forest is located north of the site. A fence restricts site access, and the area is routinely patrolled.

TBD

TBD

2.1.4.2 History

OU-2

(PFAS)

34

The area was formerly used as a sand and gravel borrow pit; however, the dates of operation for the borrow pit are unknown. After borrow excavation ceased, the borrow pits were used for the disposal of construction debris and soil. Site 34 is reported to have been the location of an undocumented, one-time drum disposal event. The exact locations, quantities, and contents of the suspected drums were not reported.

2.1.4.3 Actions Performed

A site screening investigation was conducted at Site 34 in 1993/1994. Low concentrations of SVOCs and elevated concentrations of metals were detected in subsurface soil samples. Pesticides and elevated concentrations of metals were detected in groundwater samples. Several SVOCs were detected in sediment samples, and elevated concentrations of metals were detected in surface water samples.

In 1997, contractors working at the site discovered 5-gallon plastic pails containing a mixture of commonly used solvents (chlorinated VOCs and SVOCs). The origin of the pails is unknown. An EE/CA was performed in 1997 for a soil removal action at Site 34. The recommended alternative was removal of the contaminated soil and any remaining plastic pails, with off-site disposal at a RCRA-permitted landfill. An interim removal action was conducted in 1997. During the removal action, 112 additional buried 55-gallon drums were located and removed, along with 800 cubic yards of contaminated soil. The contaminated soil was disposed off-site at a RCRA-permitted Subtitle D landfill. The drums were handled as hazardous waste based on the flammability and elevated concentrations of solvents in drum contents.

2.1.4.4 Current Status

Site 34 is not in use. An anomaly excavation was conducted in July 2011 to remove anomalies detected by geophysical survey completed in March 2010. Construction debris discovered at the anomaly locations was removed and stockpiled at the site. The RI fieldwork was divided into two phases and was completed in March 2012. A continuation of the anomaly investigation to remove subsurface debris remaining in the ground and collect addition investigation samples was completed by Tetra Tech in April 2014. The draft RI report was reviewed by the NAS Patuxent River Partnering Team, at which time EPA determined that additional groundwater characterization will be necessary for PFOS/PFOA based upon debris found within the anomalies. Groundwater sampling for PFAS in groundwater was completed in June 2017 and PFAS concentrations were found in the shallow groundwater at Site 34. Based on the PFAS detections, the NAS Patuxent River Partnering Team agreed additional PFAS sampling was necessary in all site media and agreed in April 2018 to revise the draft RI report to

Response

Complete

TBD

(minus

PFAS)

LTM

IRA

1997

TBD

exclude the risk to PFAS found in groundwater since further risk screening levels are necessary for comparison to PFAS site data; therefore, PFAS site media for Site 34 will be addressed in an expanded RI. In 2020, EPA management agreed that the non-PFAS site media could be called OU-1 and PFAS site media could be called OU-2. The revised draft OU-1 RI report, which excludes PFAS media, is on hold while the Navy conducts two additional rounds of groundwater monitoring to assess a few COCs found in the groundwater. PFAS site media under OU-2 will be further characterized with an expanded RI for additional PFAS sampling. The Navy performed the initial phase of sampling for the expanded RI for PFAS media in July 2022 and completed four new well installations in February 2023. The second phase of well sampling for PFAS will be conducted in the future.

2.1.5 Site 55–Former Hazardous Waste Storage Hut

Site No.	OU	Relative Risk	Desktop Evaluation	PA/SI	RI/FS	PRAP	ROD	RD	RA	LTM	IRA	Remedy In Place	Response Complete
55		High			2013- 2024	2025	2026				Soil in 2017		

2.1.5.1 Site Location

Site 55 is a portion of the perennial stream downgradient from Site 24. The portion of the stream to be investigated is located southeast of the intersection of Standley Road/Sears Road and adjacent to the former location of a temporary hazardous waste storage hut.

2.1.5.2 History

Materials containing PCBs were previously stored in the former hazardous waste storage hut located upgradient from the site. Sampling associated with the RI for Site 24 identified PCB concentrations in sediment in a portion of the stream. Based on these findings, the Navy designated this as Site 55 in the ER Program. The FFA did not list or include Site 55 as a site that required action under the CERCLA program.

2.1.5.3 Actions Performed

During an RI conducted at Site 24 in 1996, PCBs were detected in two stream sediment samples in the ditch downgradient of Site 24, close to the location of a former hazardous waste storage area that was near the stream channel. No documented releases have been reported from the former hazardous waste storage area. The RI for Site 55 was started in 2013 and the fieldwork was divided into two phases: a phase for soil, sediment, and surface water sampling and a phase for well installation and groundwater sampling. The first phase was completed in August 2013 and the second phase was completed in April 2015. The RI has characterized the extent of PCBs in soil, sediment and surface water and the groundwater investigation is ongoing.

2.1.5.4 Current Status

The former hazardous waste storage hut is no longer in use. Based upon the RI results and human health and ecological risk screening for soil, sediment and surface water, a Final EE/CA was completed in August 2015. The EE/CA outlines the removal action alternatives and supports a NTCRA for PCBs in soil and sediment at Site 55. The EE/CA report was followed by a public comment period and a signed action memorandum in September 2015. The NTCRA for PCBs in soil and sediment was completed in May 2017 followed by the final closeout report in September 2017. Additionally, based upon chlorinated VOC detections in the groundwater at Site 55 the NAS Patuxent River Partnering Team agreed further investigation of VOCs was necessary. A Final Technical Memorandum for additional groundwater investigation was completed in November 2017. Four new monitoring wells were installed in March 2018 and sampled in April 2018 to determine the nature and extent of VOCs at Site 55. The draft RI report was submitted for regulatory review in January 2019. Based upon regulatory comments from EPA and MDE, the NAS Patuxent River Partnering Team agreed to collect two rounds of additional groundwater in ternds in the chlorinated VOCs found in the groundwater. The last round of sampling was completed in February 2020 and a technical memorandum summarizing the additional two rounds and revised groundwater risk assessment was completed in June 2020. The draft RI report was revised and resubmitted for regulatory comments on the revised draft RI were received by

EPA and MDE in February and March 2021. Currently, the RI report is on hold while concerns by EPA and MDE about metals and vinyl chloride in the groundwater are discussed with the NAS Patuxent River Partnering Team and Tier II.

2.1.6 Site 56–Hazardous Waste UST

Site No.	OU	Relative Risk	Desktop Evaluation	PA/SI	RI/FS	PRAP	ROD	RD	RA	LTM	IRA	Remedy In Place	Response Complete
56		High			2015- 2025	TBD	TBD				TBD		

2.1.6.1 Site Location

Site 56 is the location of a former waste oil storage tank. The site is located along a slope and drainage ditch located adjacent to the eastern edge of Bohne Road and northwest of the fuel truck parking area of Site 6.

2.1.6.2 History

Liquids containing PCBs were previously stored in a partially buried 10,000-gallon waste oil storage tank at the boundary of Site 6. The former waste oil storage tank was excavated and scrapped in 1992. The FFA did not list or included Site 56 as a site that required action under the CERCLA program.

During the RA performed in May 2008 for Site 6 OU-2, soil was excavated from the former location of the waste oil storage tank in an attempt to remove all surface and subsurface soil containing PCB concentrations greater than the RA action level of 1,000 micrograms per kilogram (μ g/kg). However, the extent of subsurface soil contamination was more extensive than anticipated. Due to funding limitations and schedule constraints for the RA plus the presence of an aboveground pipeline immediately adjacent to the excavation, the Navy stopped excavation after removing approximately 674 tons (449 cubic yards) of PCB-contaminated soil. The results for the Site 6 OU-2 RA post-excavation confirmatory samples indicated PCBs were still present in the floor and sidewall soils of the northern portion of the excavation at concentrations exceeding the RA cleanup level.

2.1.6.3 Actions Performed

In June 2008, direct push sampling was performed around the perimeter of the excavated area to characterize the extent of PCBs in the subsurface soil beyond the limits of excavation completed during the Site 6 OU-2 RA. Results indicated PCBs exceeding the cleanup level in subsurface soil extended 30 feet beyond the RA excavation footprint.

2.1.6.4 Current Status

Based on the results of post-excavation confirmatory samples and results of subsurface samples collected in June 2008, additional investigation is necessary to delineate the extent of PCB-contaminated soils. Consequently, the Navy decided to designate this area as a new ER site. A revised final RI technical memorandum was completed in January 2018. This additional RI includes the installation of new monitoring wells and groundwater and soil sampling for PFAS. The UFP-SAP for the RI was completed in December 2019 and RI field activities were completed in March 2020. Comments on the RI report were received by EPA and MDE in 2021. EPA accepted responses to comments on the RI report. MDE had additional comments which were discussed by the partnering team at the April 6, 2022 partnering meeting. At this meeting the Navy agreed additional sampling for TPH-DRO and PCBs would be completed for further delineation of petroleum hydrocarbons and PCBs. Currently, the Navy is preparing a UFP-SAP for this expanded RI effort at Site 56.

Remedy In Place Sites

3.1 Site Descriptions

3.1.1 Site 1—Fishing Point Landfill

Site No.	OU	Relative Risk	Desktop Evaluation	PA/SI	RI/FS	PRAP	ROD	RD	RA	LTM	IRA	Response Complete
1	OU-1	NA			1998	1999	2000	2002	2003	2001- 2006, 2010-		
1	OU-2	High				2005	2005	2006	2006- 2008			2008

3.1.1.1 Site Location

Fishing Point is located along the shoreline of the Patuxent River in the northern portion of the station, upstream of the confluence of the Patuxent River and the Chesapeake Bay (Figure 2). The majority of the site is a low, flat-lying meadow and wetland area. A wooded area is present to the southeast.

3.1.1.2 Operable Units

To efficiently manage remedial action priorities, Site 1 and adjacent Site 12 were divided into two operable units as summarized below.

- OU-1 consists of soil and groundwater at Site 1 and adjacent Site 12, and surface water and sediment in the Patuxent River adjacent to Site 1.
- OU-2 consists of surface water and sediment in the marsh south of the Site 1 landfill and west of the Site 12 landfill.

3.1.1.3 History

The site covers approximately 15 acres in area and was used between 1960 and 1974 for the disposal of an estimated 54,350 tons of solid waste and 120 gallons of liquid waste generated by the facility. Liquid wastes deposited at the landfill consisted primarily of liquid-soaked rags and the liquid residue in cans. Solid waste that was disposed included petroleum, oil, and lubricant (POL) products, construction debris, sewage treatment plant sludge, paints, paint thinners, solvents, antifreeze products, photographic laboratory wastes, pesticides, miscellaneous station wastes, and residue from the open burning of various liquid wastes. Disposal operations consisted of landfilling waste material in 10-foot lifts along a 50-foot working face.

3.1.1.4 Actions Performed

Site 1 was included in the Initial Assessment Study (IAS) (Fred C. Hart Associates, Inc., 1984) conducted at NAS Patuxent River in 1984. A confirmation study was recommended for Site 1 because of the potential for contaminants to leach and migrate in groundwater from the site to the Patuxent River and/or the Chesapeake Bay and subsequently accumulate in aquatic organisms.

A Naval Assessment and Control of Installation Pollutants (NACIP) Program confirmation study was conducted at Site 1 between 1985 and 1987. Metals were detected in groundwater and surface water samples, and low concentrations of volatile organic compounds (VOCs) were detected in groundwater. Additional sampling was recommended for Site 1 due to the potential for contamination from the site to pose a risk to human health or the environment.

An Interim Remedial Investigation (IRI) was conducted at Site 1 in 1991. VOCs, semi-volatile organic compounds (SVOCs), and metals were detected in groundwater samples. The RI/FS was completed in 1998. The RI included sampling of soil and groundwater as recommended in the IRI report to determine the presence of contaminants in these media and to verify previous results. The Feasibility Study (FS) evaluated two alternatives for capping the landfill.

A shoreline protection program was initiated at the site in 1993 as an Interim Removal Action (IRA) to prevent landfill wastes from being washed into the Patuxent River. Offshore stone breakwater structures were constructed along the shoreline, and sand was placed as beach fill material between the original shoreline and the breakwater structures. A cobble-covered shoreline was also constructed on the western shoreline of the site. An Engineering Evaluation/Cost Analysis (EE/CA) was conducted for the site prior to initiation of the remedial action.

3.1.1.5 Current Status

Site 1 is currently in use in accordance with the ROD. Current use of the site consists of military training and limited recreational use. The current status of OU-1 and OU-2 is summarized below.

- 0U-1
 - The Navy and EPA signed a ROD for Sites 1/12 OU-1 on February 8, 2000.
 - MDE issued a letter of concurrence on January 27, 2000.
 - Remedial action began on April 3, 2000, and was completed on October 31, 2001. The remedial construction closeout report for OU-1 was submitted to EPA on March 20, 2002.
 - The main components of the selected remedial action consisted of placing a soil cover (minimum 2-foot thickness) over the waste disposal areas of Site 1 (the Fishing Point Landfill) and Site 12 (the Rifle Range Landfill), shoreline stabilization, land use restrictions, mitigation for emergent wetlands that were adversely impacted during construction of the soil cover, long-term monitoring, maintenance of the stormwater management system, vegetation cover, and erosion control structures.
 - Documentation of LUCs was completed in 2007.
 - In 2004, the passive landfill gas vent system was deemed to be unnecessary due to the low volume of gas
 produced by the landfill (CH2M HILL, 2004). Perimeter landfill gas monitoring was conducted to verify that
 complete closure of the landfill gas vent system will not result in off-site transport of landfill gas
 - The wetland compensation component of the OU-1 ROD was completed in October 2004 with the construction of a 1.8 acre non-tidal freshwater wetland at Site 5. A five-year wetland monitoring program began in 2004 to monitor the condition of the wetland, and after five years of monitoring, the wetland continues to flourish. The MDE requirement for five years of monitoring of the constructed wetland has been completed and the monitoring report for the last year of monitoring was submitted in March 2010. The annual monitoring documented that the wetland is functional and stable.
- OU-2
 - An ecological risk assessment was completed for OU-2, and the conclusions of the ecological risk assessment identified no risk to the ecological receptors. However, lead was detected in surface water at concentrations exceeding the ambient water quality criterion.
 - An updated human health risk assessment conducted in 2003 did not identify any unacceptable human health risks.
 - Prior to 2003, it was believed that lead detected at the site originated from the waste disposal activities at the landfill. Further evaluation undertaken as part of the FS indicated that the lead most likely originated from an adjacent rifle range backstop.

- A revised FS prepared in 2005 identified a removal action and in-situ mitigation for lead to eliminate the exceedance of the ambient water quality criterion (AWQC) for lead.
- A ROD was signed for OU-2 in September 2005.
- The Remedial Design for OU-2 was completed in September 2007.
- The OU-2 Remedial Action began on September 27, 2007, and was completed on May 9, 2008.
- The OU-2 Construction Closeout Report was completed in September 2008.

The Final Post-Closure Operation and Maintenance Manual for Sites 1/12 OU-1 was submitted in June 2008. The following operation and maintenance activities will be performed periodically at Sites 1/12 to meet long-term post closure care requirements:

- Semi-annual visual landfill cover inspections and maintenance, as necessary; mowing of the landfill vegetative cover; and
- Groundwater monitoring every 15 months to monitor constituent concentrations at the perimeter and downgradient of the landfill.

3.1.1.6 Land Use Controls

The revised final LUC Implementation Plan for OU-1 of Sites 1/12, which was provided to the NAS Patuxent River Department of Public Works in July 2011, presents information on how the LUC portion of the remedy selected in the ROD for this site will be implemented, maintained and enforced (CH2M HILL, 2011a). The ROD for Sites 1/12 OU-1 requires the following performance objectives for the LUC remedy to be implemented at Sites 1/12 OU-1 and to be incorporated into the deed and other LUC mechanisms:

- Prevent exposures to contaminants remaining that pose potential risks exceeding acceptable risk levels;
- Prevent intrusive activities that will disrupt the integrity of the landfill soil cover; and
- Prevent exposures to contaminants in groundwater that pose potential risks exceeding acceptable risk levels.

Actions to be taken consist of the following:

- Prohibit residential use and limit future development within the LUC boundary;
- Maintain the integrity of the landfill soil cover; and
- Prohibit use of groundwater beneath and immediately downgradient of Sites 1 and 12.

3.1.2	Site 6 OU-1—Bohneyard
-------	-----------------------

Site No.	OU	Relative Risk	Desktop Evaluation	PA/SI	RI/FS	PRAP	ROD	RD	RA	LTM	IRA	Remedy In Place	Response Complete
6	0U-1	NA			1996	1999	1999	2000	2001			2001	

3.1.2.1 Site Location

Site 6 is located south of Bohne Road in the northwestern quadrant of the station, adjacent to the Fuel Farm and east of the intersection of Bohne Road and the nearby taxiway. For purposes of the ER Program, Site 6 consists of two discrete areas referred to as Site 6 and 6A. Site 6 comprises the western portion of the ER site where a fuel truck parking area was constructed as part of the final remedy. Site 6A refers to the area east of the fuel truck parking area that is currently used for storage of equipment and materials. Surface drainage at Site 6 is primarily westward toward an unnamed drainage channel. This drainage channel discharges into the Supply Pond north of the Fuel Farm, and eventually flows into the West Patuxent River seaplane basin.

3.1.2.2 Operable Units

To efficiently manage remedial action priorities at Site 6 and meet station needs for land use, Site 6 was divided into two operable units. OU-1 consists of soil in the area where drums and tanks historically were stored, and in

the storage area to the east referred to as Site 6A. OU-2 consists of downgradient surface water and sediment as well as groundwater beneath and downgradient of both Site 6 and 6A.

3.1.2.3 History

The site occupies a total of approximately 14 acres and was used for multiple purposes in the past. Between 1943 and 1949, the area was used for the disposal of approximately 6,000 tons (107,000 cubic feet) of fly-ash and bottom-ash material generated by the station's coal-fired power plant. This material reportedly covered the area in a 6-inch thick layer of ash. Between 1949 and approximately 1955, the area was used as the Defense Property Disposal Office (DPDO) storage yard. Beginning about 1955, an estimated 8 tons of liquid wastes were stored in drums and a partially buried 10,000-gallon tank at the site. Many of the drums stored at the site reportedly leaked. The drums and tank were removed, and in October 1989, approximately 6 inches of sludge was placed over the site. Liquid wastes stored at Site 6 included POL wastes, solvents, paint thinners, paints, and oil-water separator sludge. Scrap metal and faulty or unused vehicles and equipment were also stored at the site.

3.1.2.4 Actions Performed

Site 6 was included in the 1984 IAS for NAS Patuxent River. A confirmation study was recommended for Site 6 because of the potential for oils, solvents, and metals released at the site to migrate to the West Patuxent seaplane basin via groundwater and surface runoff.

The NACIP Program confirmation study was conducted at Site 6 between February and June 1984. VOCs, oil and grease, and metals were detected in groundwater samples. Oil and grease and metals were also detected in soil samples.

Site 6 was included in the RCRA Facility Assessment (RFA) (A.T. Kearney, 1989) conducted at NAS Patuxent River in 1988-89. The site was in use at the time of the RFA site visit, and substantial soil staining was observed during that site visit.

An IRI was conducted at Site 6 in 1991. VOCs were detected at several monitoring well locations for three rounds of groundwater sampling. Petroleum hydrocarbons and elevated concentrations of metals were detected in soil samples. Some surface soil samples contained very low concentrations of VOCs, but deeper samples collected at the same locations did not contain detectable VOC concentrations.

An EE/CA report for a Non-Time Critical Removal Action (NTCRA) was prepared in 1994 for Site 6 OU-1. Results for sampling conducted to support the EE/CA were comparable to results obtained for samples collected during previous investigations. The remedial alternative recommended in the Site 6 OU-1 EE/CA report was the excavation and off-site bioremediation of contaminated soil.

A Focused FS was prepared in 1999 for Site 6 OU-1, and the PRAP and ROD were issued in 1999. The selected remedy identified in the ROD consisted of capping contaminated soil at Site 6 with asphalt and concrete for the refueling truck parking lot and a soil and gravel cover in areas not covered by the parking lot.

3.1.2.5 Current Status

Site 6 is currently used as a parking area for aircraft refueling trucks in accordance with the OU-1 ROD. Site 6A is in use as a storage area for equipment and other materials.

The current status of OU-1 is summarized below.

- 0U-1
 - MDE issued a letter of concurrence for the ROD on September 16, 1999, and the Navy and EPA signed the Site 6 OU-1 ROD on September 29, 1999.
 - Remedial action for OU-1 began on October 18, 1999, and was completed on May 10, 2001. The selected
 remedial action was to cap the site with asphalt and concrete to meet base reuse needs for a parking area
 for refueling trucks, and to cover the remaining contaminated soil with a soil and gravel cover.

To address an emerging future reuse of a portion of Site 6 (i.e., Site 6A), a post-ROD investigation was conducted to specifically address potential risk from chromium. The investigation did not identify unacceptable risks for soil based on unrestricted land use. Consequently, a 'No Action' OU-1 ROD Amendment was signed by the Navy and EPA for Site 6A soil on September 23, 2004. Site 6A OU-1 has subsequently been removed from the ER Program; however, LUCs are in place to ensure the continued integrity of the asphalt and soil cover.

3.1.2.6 Land Use Controls

The revised final LUC Implementation Plan for Site 6 OU-1, which was provided to the NAS Patuxent River Department of Public Works in July 2011, presents information on how the LUC portion of the remedy selected in the ROD for this site will be implemented, maintained and enforced (CH2M HILL, 2011b). The ROD for Site 6 OU-1 requires the following performance objectives for the LUC remedy implemented at Site 6 be incorporated into the deed and other LUC mechanisms:

- Prevent exposures to contaminants remaining in site soil that pose potential risks exceeding acceptable risk levels; and
- Prevent intrusive activities that will disrupt the integrity of the concrete parking lot, asphalt cover, or soil cover on the site.

Actions to be taken to accomplish the performance objectives are as follows:

- Prohibit residential use of the site;
- Prohibit digging or any other intrusive activity that could affect the integrity of the concrete parking lot, asphalt cover, or soil cover; and
- Annual visual inspections and maintenance of the concrete parking lot, asphalt cover, or soil cover, as necessary.

3.1.3 Site 11—Former Sanitary Landfill

Site No.	OU	Relative Risk	Desktop Evaluation	PA/SI	RI/FS	PRAP	ROD	RD	RA	LTM	IRA	Remedy In Place	Response Complete
11	0U-1	NA				1996	1996	1997	1997	1997- 2008		2000	
11	OU-2	High			2003- 2008	2008	2008			2009-		2008	

3.1.3.1 Site Location

Site 11 - Former Sanitary Landfill is located in a former sand and gravel pit in the southwestern quadrant of the base. Site 11 was active as the main disposal area for the installation from 1974 to 1980 and occupies approximately 6.5 acres. A 10-acre landfill (referred to as the "Current Landfill"), which was closed in 1994, is located immediately adjacent to and northeast of Site 11. This landfill operated from 1980 until the Current Landfill stopped receiving waste and closed on September 30, 1994. Both the current and former landfills were capped in 1997. The site included a flared landfill gas collection system and leachate collection system. Operation of the flare ceased in 2008, and the landfill gas collection system was modified to allow passive venting of landfill gas. Surface water runoff from the site flows into streams located along the sides of the current landfill. The streams discharge into Pond 3 (Holton Pond), which is located 2,500 feet north of the site.

3.1.3.2 Operable Units

To efficiently manage remedial action priorities, Site 11 was divided into two operable units as described below:

• OU-1 is the landfill and an interim removal action was implemented to reduce the potential long-term risk to human health and the environment associated with contaminants from the landfill. The IRA consisted of a RCRA Subtitle D cap and a landfill gas collection and treatment system, (i.e., gas flare) as well as monitoring of

the landfill gas, and groundwater monitoring. The cap was designed to allow the control, treatment, and monitoring of landfill gases. The amount of leachate generated over time is expected to decrease because of the impermeable landfill cap, which reduces or prevents vertical infiltration of precipitation through the landfill wastes. During the remedial action, the leachate collection system connecting Former Landfill and Current Landfill was evaluated and upgraded. In addition, the cap limits possible exposure to landfill wastes. The IRA was consistent with long-term remedial goals for the site.

• OU-2 consists of groundwater, surface water, and sediment. The RI/FS was completed in September 2008, and the OU-2 ROD was signed by EPA on October 15, 2008.

3.1.3.3 History

Site 11 occupies approximately 6.5 acres and was used between 1974 and 1980 for the disposal of solid and liquid waste generated by the facility. The landfill was the station's primary disposal site following closure of the Fishing Point Landfill (Site 1). Approximately 22,500 tons of trash and 40 tons of oil-contaminated soils, POL wastes, paints, antifreeze products, solvents, paint thinners, pesticides, and photographic laboratory chemicals were disposed at this site. A leachate collection system is in use at the site, which collects and directs leachate generated by the landfill to the METCOM wastewater treatment facility.

3.1.3.4 Actions Performed

Site 11 was included in the 1984 IAS conducted at NAS Patuxent River. A confirmation study was recommended for Site 11 because of the potential for contaminants leaching into groundwater to migrate via groundwater to Pond 3 (Holton Pond) and Pine Hill Run.

The NACIP Program confirmation study was conducted at Site 11 between 1985 and 1987. VOCs and metals were detected in groundwater and surface water samples, and metals were detected in soil and sediment samples. Additional sampling was recommended for Site 11 to identify potential risks to human health or the environment.

A hydrogeologic study of the current and former landfills was conducted in 1989. VOCs and metals were detected in groundwater samples, and VOCs were also detected in surface water samples. Sampling results for an interim remedial investigation conducted at Site 11 in 1991 indicated VOCs and elevated concentrations of metals groundwater. VOCs were also detected in surface water.

Site 11 was capped in 1997, although an RI/FS had not yet been completed to evaluate the entire site. A ROD for OU-1 was signed by EPA on July 29, 1996. Remedial action began on June 25, 1996, and was completed on March 3, 1997. The remedial construction closeout report for OU-1 was submitted to EPA on March 31, 1999, and EPA approved the report on August 3, 1999.

In 2001, a five-year review was conducted for Site 11 OU-1 as required under CERCLA to ensure that the implemented remedy for OU-1 remains protective of human health and the environment. The start date for the five-year review period was triggered by the start of remedial action in June 1996. The initial five-year review report for Site 11 OU-1 was submitted to EPA in July 2001.

3.1.3.5 Current Status

Site 11 is not in use. A ROD for Site 11 OU-1 was signed by EPA on July 29, 1996. MDE issued a letter of concurrence on November 20, 1995. Initial fieldwork on the RI/FS for groundwater, surface water, and sediment under OU-2 was conducted in 1996 and 1997. Optimization and evaluation of operation and maintenance activities associated with the landfill cap are ongoing. The landfill gas collection and treatment system was shut down in 2008 and the gas collection system converted to a passive venting system. Additional RI fieldwork was completed in 2004 through 2006. An updated groundwater monitoring plan for long-term monitoring was submitted to MDE in 2010 as part of an update to the post-closure operations and maintenance manual (CH2M HILL, 2010).

The RI and Focused Feasibility Study (FFS) reports for OU-2 were completed in July 2008, and the OU-2 ROD -2 was signed by EPA on October 15, 2008. The selected remedial alternative consisting of LUCs and long-term

monitoring will be implemented over the next five years and reevaluated after each five year period to optimize the groundwater monitoring program.

A Final Post-Closure Operation and Maintenance Manual for Site 11 was approved by MDE in December 2010. This manual included the abandonment of monitoring wells (MW-22 and MW-23) and the installation of new compliance wells MW-25 and MW-26 to meet MDE requirements. The following operation and maintenance activities will be performed periodically at Site 11 to meet long-term post closure care requirements:

- Semi-annual visual landfill cover inspections and maintenance, as necessary;
- Mowing of the landfill vegetative cover;
- Landfill gas monitoring will be conducted quarterly using six gas monitoring wells currently installed along the perimeter of the landfill to comply with MDE and Federal solid waste regulations (COMAR 26.04.07.03B(9) and 40 CFR 258.23, respectively);
- Groundwater monitoring every six months to monitor constituent concentrations upgradient (two wells) and downgradient (three wells) of the landfill to comply with both CERCLA requirements associated with the OU-1 and OU-2 RODs and MDE solid waste post-closure requirements for landfills; and
- During the semi-annual monitoring groundwater monitoring event conducted prior to the end of each CERCLA Five Year Review period, all monitoring wells at the landfill will be sampled to meet requirements of the CERCLA Five-Year Review Process and the OU-2 ROD.

In a technical memorandum submitted to EPA and MDE in August 2005, the Navy recommended removing the landfill gas collection and flare system from service and allowing the landfill gas to be passively vented to the atmosphere. The landfill gas probes were monitored monthly for first three months and quarterly thereafter for up to one year after the landfill gas collection and flaring system was removed to demonstrate compliance with the MDE landfill closure regulations (COMAR 26.04.07.21). In February 2009, after finalizing the technical memorandum, the flare system was shut down and landfill gas was monitored monthly until April 2009. In April 2009, the landfill gas collection was converted to a passive gas venting system. Landfill gas probes were monitored quarterly through December 2009, and did not identify a release of methane from the landfill. As a result of discussion with the MDE SWP, the Navy resumed quarterly landfill gas monitoring in 2010. Such monitoring will continue until MDE SWP concurs that gas monitoring is no longer required.

In June 2008, the Navy recommended modifications to the leachate collection system (LCS) at Site 11 in a technical memorandum submitted to EPA and MDE. The Navy proposed temporarily blocking off the southern portion of the LCS where located below the water table to determine if groundwater intrusion is the likely source of the liquids captured by the LCS and subsequently discharged to the METCOM wastewater treatment facility. The Navy further proposed to monitor the hydrogeologic impacts and leachate collection rates and quality for one year to determine impacts associated with the modification. Modifications to and operation of the LCS would be reevaluated after the one year monitoring period. In October 2013, the Navy in agreement with MDE Solid Waste Operations Division (SWOD) collected samples and water parameters to determine whether or not water in the leachate collection system had similar chemistry to groundwater in adjacent monitoring wells next to the Site 11 Former Landfill. The Navy and MDE SWOD met in September 2014 to discuss evaluation of the sampling results and non-intrusive options for investigating the depth to waste and groundwater beneath the former landfill. The Navy is proceeding forward with non-intrusive investigation methods to help determine the impact and flow of leachate or groundwater to the LCS piping and manholes from the former landfill.

3.1.3.6 Land Use Controls

The revised final LUC Implementation Plan for Site 11 OU-1 was provided to the NAS Patuxent River Department of Public Works in July 2011 and presents information on how the LUC portion of the remedy selected in the ROD for this site will be implemented, maintained and enforced (CH2M HILL, 2011c). The ROD for Site 11 OU-1 requires the following performance objectives for the LUC remedy to be implemented at Site 11 and to be incorporated into the deed and other LUC mechanisms:

- Prevent exposures to contaminants and wastes remaining at the site that pose potential risks exceeding acceptable risk levels;
- Prevent intrusive activities that will disrupt the integrity of the landfill cap; and
- Prevent exposures to contaminants in groundwater that pose potential risks exceeding acceptable risk levels.

Actions to be conducted consist of the following:

- Prohibit residential use of the site and limit future development within the LUC boundary;
- Maintain the integrity of the existing landfill cap; and
- Prohibit portable use of groundwater beneath and immediately downgradient of the site.

3.1.4 Site 12—Landfill Behind Rifle Range

Site No.	OU	Relative Risk	Desktop Evaluation	PA/SI	RI/FS	PRAP	ROD	RD	RA	LTM	IRA	Remedy In Place	Response Complete
12	0U-1	NA			1998	1999	2000	2002	2003	2001-		2005	
12	OU-2	NA			2004- 2005	2005	2005	2006	2006- 2008			2008	2009

3.1.4.1 Site Location

Site 12 is located between the old rifle range and Fishing Point Landfill (Site 1), along the south shoreline of the Patuxent River on the northern portion of the base. The site is covered by grasses and low bushes.

3.1.4.2 Operable Units

To efficiently manage remedial action priorities, Site 12 and adjacent Site 1 were divided into two operable units as summarized below:

- OU-1 consists of soil and groundwater at Site 12 and adjacent Site 1, and surface water and sediment in the Patuxent River adjacent to Site 1.
- OU-2 consists of surface water and sediment in the marsh south of the Site 1 landfill and west of the Site 12 landfill.

3.1.4.3 History

Site 12 covers approximately 2 acres and was used as an alternate disposal site from the 1950s until 1960. The main disposal area for the station's industrial waste during this time period was the Hermanville Disposal Area (Site 4).

3.1.4.4 Actions Performed

Site 12 was included in the IAS conducted at NAS Patuxent River in 1984. A confirmation study was not recommended for Site 12 because of the inert nature of the materials disposed at the site. Waste at Site 12 consists of household debris as well as other miscellaneous items. The RI/FS for Site 12 was completed in 1999.

3.1.4.5 Current Status

Site 12 is currently in use in accordance with the ROD. Current use of the site consists of military training activities and limited recreational use. The current status of each operable unit is summarized below.

- 0U-1
 - The Navy and EPA signed a ROD for Sites 1/12 OU-1 on February 8, 2000.
 - MDE issued a letter of concurrence on January 27, 2000.

- Remedial action began on April 3, 2000, and was completed on October 31, 2001. The remedial construction closeout report for OU-1 was submitted to EPA on March 20, 2002.
- The main components of the selected remedial action consisted of placing a soil cover (minimum 2-foot thickness) over the waste disposal areas of Site 1 (Fishing Point Landfill) and Site 12 (Rifle Range Landfill), shoreline stabilization, land use restrictions, mitigation for emergent wetlands that were adversely impacted during construction of the soil cover, long-term monitoring, maintenance of the stormwater management system, vegetation cover, and erosion control structures.
- Documentation of LUCs was completed in 2007.
- The wetland compensation component of the OU-1 ROD was completed in October 2004. A five-year wetland monitoring program began in 2005 to monitor the condition of the wetland, and after five years of monitoring, the wetland flourished. The final monitoring report for the five-year monitoring period was submitted on March 31, 2010.
- In 2004, the passive landfill gas vent system was deemed to be unnecessary due to the low volume of gas produced by the landfill (CH2M HILL, 2004). Perimeter landfill gas monitoring was conducted to verify that complete closure of the landfill gas vent system did not result in off-site migration of landfill gas.
- OU-2
 - An ecological risk assessment was completed for OU-2, and risks to ecological receptors were not identified. However, lead was detected in surface water at concentrations exceeding the ambient water quality criterion.
 - An updated human health risk assessment conducted in 2003 did not identify any unacceptable human health risks.
 - Prior to 2003, it was believed that lead detected at the site originated from the waste disposal activities at the landfill. Further evaluation undertaken as part of the FS indicated that the lead is most likely from an adjacent rifle range backstop.
 - A FS prepared in 2005 recommended a removal of soil with lead concentrations exceeding 400 milligrams per kilogram (mg/kg) and in-situ stabilization of remaining soil. The goal of the removal action was to reduce surface water concentrations of lead to concentrations less than the ambient water quality criterion.
 - A ROD was signed for OU-2 in September 2005.
 - The Remedial Design for OU-2 was completed in September 2007.
 - The OU-2 Remedial Action began on September 27, 2007, and was completed in May 2008.
 - The OU-2 Construction Closeout Report was completed in September 2008.

The Final Post-Closure Operation and Maintenance Manual for Sites 1/12 OU-1 was submitted in June 2008. The operation and maintenance activities and Land Use Controls performed at Sites 1/12 are discussed in Section 3.1.1 above as part of the discussion for Site 1.

3.1.5 Site 17—Pesticide Control Shop Building 841

Site No.	OU	Relative Risk	Desktop Evaluation	PA/SI	RI/FS	PRAP	ROD	RD	RA	LTM	IRA	Remedy In Place	Response Complete
17	0U-1	NA			1991- 1998	1998	1998, 2001ª	1998	1999- 2001			2000	2002
17	OU-2	NA			2003- 2006	2006	2006	2009	2006- 2009			2009	2016

Notes:

^a ROD Amendment

3.1.5.1 Site Location

Site 17 is located at the intersection of Tate Road and Buse Road in the west-central portion of the station. Pond 3 (Holton Pond) is located southwest of the site and Pond 4 (Calvert Pond) is located west of the site. Surface runoff from the site collects in an adjacent drainage ditch that discharges to Pond 3. Building 841, the Pesticide Shop, has been demolished.

3.1.5.2 Operable Units

To efficiently manage remedial action priorities, two operable units were identified for Site 17 as summarized below.

- OU-1 consists of soil that was within the fenced source area adjacent to Building 841.
- OU-2 consists of groundwater, surface water, and sediment downgradient of Site 17.

3.1.5.3 History

Site 17 was used between 1962 and 1989 as a mixing, storage, and general staging area for the station's pest and weed control program. An estimated 300 to 400 gallons of pesticide rinsate were generated per day. Until 1979, the rinsate was released to an interior mixing sink, an exterior washrack and asphalt wash pad, an exterior curbed concrete wash pad, and an exterior dry well.

3.1.5.4 Actions Performed

Site 17 was included in the IAS conducted at NAS Patuxent River in 1984. A confirmation study was recommended for Site 17 because of the potential for human ingestion of pesticides that could bioaccumulate in the fish in Pond 3.

The NACIP Program confirmation study was conducted at Site 17 between 1985 and 1987. Low concentrations of pesticides were detected in groundwater samples. Pesticides were also detected in moderate concentrations in soil and sediment samples, and elevated concentrations of pesticides were detected in a surface water sample. Based on the sampling results, it was confirmed that a hazard to human health and the environment was present at Site 17.

An EE/CA report was prepared in 1989/1990 for Site 17 because pesticide contamination was confirmed during confirmation study sampling. The EE/CA report summarized the results of pre-response activities, and developed, evaluated, and recommended potential response action alternatives. The remedial alternative recommended in the EE/CA report for Site 17 was the excavation and disposal of contaminated soil at an off-site RCRA landfill. Soil cleanup action levels of 4 parts per million (ppm) total DDT, DDD, and DDE and 2 ppm chlordane were set for Site 17. These target cleanup levels were based on a risk assessment technique based on the carcinogenic potency of individual pesticides and a reasonable but conservative exposure scenario (CH2M Hill, 1990). These levels were agreed to by the Navy in discussions with EPA and MDE. On the basis of the EE/CA, a soil removal action was performed adjacent to the southern portion of Building 841 and in the drainage ditch in March and April 1991. A total of 3,245 tons of contaminated soil were excavated from the site and transported to a RCRA landfill cell in Model City, New York.

An IRI was conducted at Site 17 in 1991. High concentrations of pesticides were detected in soil samples in the source area, moderate levels were detected in sediment samples, and trace concentrations of pesticides were detected in the groundwater samples.

An evaluation by the MDE indicated that human ingestion of fish from Pond 3 with trace levels of pesticides is acceptable. ATSDR conducted a public health assessment that included fish consumption in Pond 3 (ATSDR, 1997). The report concluded that no apparent public health hazard was present, but fish consumption should be limited to 19 meals per year for a maximum of 7 years. The NAS has placed restrictions on the number of fish an individual should consume each year from Pond 3.

Another EE/CA for a NTCRA was prepared in 1994 for OU-1 (i.e., source area soil). A subsequent FFS completed for Site 17 in September 1998 determined that the preferred alternative was to haul the excavated soil off-site for

incineration and disposal. A ROD was signed on December 16, 1998, selecting excavation and off-site treatment and disposal for OU-1. Because a significantly greater quantity of contaminated soil was present on site than had originally been identified, the selected remedy was re-evaluated, and a ROD Amendment was signed on June 25, 2001, to allow portions of the site to be covered with a soil cover rather than completely excavated. Remedial action was completed for Site 17 OU-1 on October 31, 2001.

Initial field work for the Site 17 OU-2 RI was conducted in 1996. Additional field work was conducted in 2004, and the RI for OU-2 was completed in 2006. The RI determined there was potential ecological risk associated with total DDT concentrations in the sediment contained in Holton Pond, which is located downgradient of Site 17. An FFS for Site 17 OU-2 was completed in 2006 that recommended a removal action for sediment containing greater than 2,100 micrograms per kilogram of total DDT. A ROD for OU-2 was signed on September 29, 2006. MDE issued a letter of concurrence for the ROD on September 28, 2006. The RD was initiated in 2007 and was completed in 2008.

3.1.5.5 Current Status

The status of OU-1 and OU-2 are summarized below:

- Site 17 is not in use. EPA signed a ROD for Site 17 OU-1 on December 16, 1998. The selected remedy was excavation and off-site incineration of soil contaminated with pesticides, and placement of a soil and gravel cover over the area of the former pesticide shop. MDE issued a letter of concurrence for the ROD on November 16, 1998. Remedial action for OU-1 was completed on October 31, 2001, and the remedial action closeout report was issued on March 14, 2002. EPA signed a ROD Amendment on June 25, 2001, to address the excavation of a larger volume of soil than originally anticipated and Land Use Controls (LUCs) as a result of modification of the original remedy. MDE issued a letter of concurrence for the ROD Amendment on June 13, 2001. The first five-year review for OU-1 was completed by December 22, 2003.
- The Remedial Action (RA) for OU-2 began in February 2009 with the dewatering of Holton Pond. In July 2009, the dam creating the pond was breached and a dewatering channel was cut through the dam in to prevent the pond from refilling during and after the RA. In October 2009, the RA was completed, thus mitigating potential risk associated with total DDT concentrations in the sediment of Holton Pond. Upon completion of the RA, the pond was allowed to re-fill. The construction closeout report for the OU-2 RA was completed in June 2010. Additionally, the restrictions on fish consumption remained in place after the RA until fish tissue sampling and a human health risk assessment indicate that the restrictions were no longer warranted.
- In early 2015, the NAS Patuxent River Partnering Team agreed that fish tissue sampling from Holton Pond and analyzed for pesticides, antimony, and mercury to determine if the LUCs identified in the Record of Decision (ROD) (Navy, 2006) for maintaining the fish advisory consumption limit can be removed for Site 17 OU-2. Fish tissue sampling was conducted in July 2015 and the human health risk assessment in the October 2015. The human health risk assessment concluded no unacceptable risks were identified at a recreational angler ingestion of fish tissue and LUCs are not necessary for the protection of human health associated with the ingestion of fish from Holton Pond. The restriction and advisory on fish consumption was lifted.
- Additionally, since the Site 17 OU-2 ROD signed in 2006 stated "[Holton] pond will then be stocked with hatchery fish. The fish will be tested for pesticides prior to stocking the pond to determine any initial pesticide levels." and this action was not performed, an Explanation of Significant Differences (ESD) to the Site 17 OU-2 ROD was required. The ESD was signed by the Navy in June 2016 to document the actual action that was implemented for Site 17 OU-2 which was the fish population from which subsequent fish tissue sampling occurred was a native population that developed from the fish that survived the RA. The ESD is required to document the variance in the sampling protocol in the ROD and will be signed later this year by EPA and made available for public review. A RACR for Site 17 OU-2 was signed in September 2016.
- The dam at Holton pond was reconstructed at the end of 2017.

3.1.5.6 Land Use Controls

The revised final LUC Implementation Plan for Site 17 OU-1 was provided to the NAS Patuxent River Department of Public Works in July 2011 and presents information on how the LUC portion of the remedy selected in the ROD for this site will be implemented, maintained and enforced (CH2M HILL, 2011d). The ROD for Site 17 OU-1 requires the following performance objectives for the LUC remedy to be implemented at Site 17 and to be incorporated into the deed and other LUC mechanisms:

- Prevent intrusive activities that will disrupt the integrity of the soil cover; and
- Prevent exposures to contaminants remaining at the site that pose potential risks exceeding acceptable risk levels.

Actions to be conducted consist of the following:

- Prohibit excavation at the site to protect the integrity of the soil cover;
- Annual visual inspections and maintenance of the soil cover, as necessary; and
- Limit future site development to industrial uses.

3.1.6 Site 31-Tire Shop Building 307

Site No.	OU	Relative Risk	Desktop Evaluation	PA/SI	RI/FS	PRAP	ROD	RD	RA	LTM	IRA	Response Complete
31		NA		2004- 2007	2012- 2016	2016	2017	2017	2017	2018-	Soil in 2007	

3.1.6.1 Site Location

Site 31 is located at Building 307, the active Aircraft Intermediate Maintenance Department (AIMD), in the northwestern quadrant of the station. A drainage ditch leads from the building to the West Patuxent River seaplane basin.

3.1.6.2 History

The AIMD shop is responsible for cleaning aircraft tires, repairing fiberglass radomes, painting aircraft groundhandling equipment, and testing structural parts for signs of failure. The site has been used as a tire shop since 1943. Tires were cleaned in large vats containing solvent and a cleaning compound, then placed on the floor and rinsed with water. The rinsate contained organic and inorganic compounds from the brake linings. Before 1970, the rinsate drained from the building into an open ditch that discharges to the West Patuxent Basin. In 1970, the site drainage and shop floor drains were connected to a 24-inch storm drain that discharges directly to the West Patuxent River seaplane basin. An estimated 180 gallons of water were discharged each day. The quantity of water generated at Site 31 was less than the quantity generated during similar operations at Building 110/111 (Site 15).

3.1.6.3 Actions Performed

Site 31 was included in the IAS conducted at NAS Patuxent River in 1984. No visible evidence of contamination was observed in the drainage ditch during the site visit. A confirmation study was recommended for Site 31 if the confirmation study for Site 15 confirmed a hazard to aquatic life. Site 31 was included in the RFA conducted at NAS Patuxent River in 1988-89. No visible evidence of a release was observed at Site 31 during the RFA site visit.

A site screening investigation (SSI) was completed at Site 31 in 1999. Concentrations of PAHs, pesticides, and metals in West Patuxent Basin sediment slightly exceeded ecological screening levels used for the SSI, and concentrations of one PAH and three metals in soil exceeded human health screening criteria. VOCs in groundwater also exceeded MCLs for drinking water.

3.1.6.4 Current Status

Site 31 is in use. To address concerns with the 1999 SSI, an ESI was conducted in FY 2004-2005. Preliminary results from the ESI indicated a minimal area of contamination exists that may pose a risk to ecological receptors. Therefore, additional sampling was conducted in July 2006 to refine the extent of constituents at the site requiring remediation and complete an EE/CA for the site. As a result of this additional investigation, the railroad beds along which coal was historically transported to the former steam plant for the base was identified as the upgradient source of the PAHs in the ditch. The EE/CA report was completed in December 2006, and an Action Memorandum was issued in March 2007. An IRA, including confirmatory soil sampling, was performed in June 2007 to address this area. The construction closeout report was completed in May 2008.

In May 2009, additional groundwater characterization was completed to investigate the extent of VOCs in the proximity of one monitoring well with an MCL exceedance. Results indicated the presence of a VOC plume in groundwater with concentrations exceeding MCLs beyond the immediate vicinity of the well location. Based on these findings, RI field activities were conducted in 2013 and 2014 to fully characterize the extent of the VOC plume and to perform a VI assessment on building 307. The RI, FS, and PRAP were finalized in 2016. The Final ROD was signed in June 2017 for limited removal of cadmium and in-situ bioremediation of the VOC plume in groundwater. The remedial action was completed in September 2017.

Quarterly performance monitoring of the in-situ bioremediation in groundwater is scheduled to be performed over the next 3-5 years starting with 9 and 12-month post-injection sampling events. An ESD for Site 31 was completed in August 2018 to document that no additional monitoring wells will be installed, as required by the ROD; and the monitoring network at Site 31 will consist of 12 existing monitoring wells, rather than the 10 wells as required by the ROD. A RACR to document the remedy is cleaning up the VOC plume was signed by the Navy and EPA in December 2019. In April and May 2023, the Navy completed another round of in-situ bioremediation of the VOC plume with LactOil[®] and sodium bicarbonate. A total of 40 batches making up 10,000 gallons of solution were injected into seven wells in the plume over a two week period. Quarterly performance monitoring of the groundwater remedy is ongoing.

3.1.7	Site 39–Waste PCE Storage Area Building 503

Site No.	OU	Relative Risk	Desktop Evaluation	PA/SI	RI/FS	PRAP	ROD	RD	RA	LTM	IRA	Response Complete
39		NA			2005- 2007	2007	2007	2008, 2013	2009, 2014	2009-		

3.1.7.1 Site Location

Site 39 is located at Building 503 on Tate Road in the central portion of the facility.

3.1.7.2 History

Building 503 previously housed the dry cleaning and laundry operations for the station. The dry cleaning operations used tetrachloroethylene (PCE), which was stored at the facility in three steel underground storage tanks (USTs) located adjacent to the building. Spent PCE generated by dry cleaning and associated filters contaminated with PCE were stored in 55-gallon steel drums on a concrete pad outside the building.

3.1.7.3 Actions Performed

Site 39 was included in the RFA conducted at NAS Patuxent River in 1988-89. No documented releases were recorded in the files reviewed as part of the RFA for Site 39. No visible evidence of a release was observed at the site during the RFA site visit.

The site screening investigation for Site 39 was completed in 1999. VOCs were detected in groundwater and surface water. Pesticides were detected in surface water and sediment. PCBs and mercury were also detected in sediment. Concentrations of VOCs, pesticides, and mercury exceeded human health or ecological screening values.

The site is no longer used as a dry-cleaning facility, but the building is used for equipment storage. The Final RI and FS reports were submitted to EPA and MDE in August 2007. The ROD for Site 39 was signed by the Navy in September 2007. The selected remedy for Site 39 was injection of a commercial substrate product into shallow groundwater to enhance the biodegradation of PCE and associated degradation products to achieve MCLs. The remedial design was initiated in August 2008, which resulted in selection of 3-D Microemulsion (*3DMe*)[™], for injection, and the RD/RA activities were completed in August 2009. A remedial action construction closeout report was completed in March, 2010. Following the first injection, monitoring showed a second injection was necessary to continue bioremediation of the plume to reach MCLs. A second substrate injection was performed in February 2014 and performance monitoring of the groundwater is completed semi-annually. VOC concentrations have declined since substrate injections were completed but have not achieved MCLs in all the monitoring wells.

3.1.7.4 Current Status

In September 2022, the Navy performed a third round of substrate injection with LactOil[®], diammonium phosphate, and a bacteria bioaugmentation culture. A total of 2,522 gallons of solution was injected at 29 locations north and south of Tate Road. The last round of performance monitoring was completed in January 2023.. LTM is anticipated to continue for an additional 4-5 years to gauge the effectiveness of the third substrate injection.

In March 2015, a VI assessment was completed in Building 503 to evaluate building conditions prior to occupancy in July 2015. The VI assessment concluded the VI pathway may be complete under current building use; however, there was no immediate concern inside the building. Two additional rounds of indoor air sampling were conducted in March 2016 and June 2017 to evaluate the VI pathway and if it posed a potential risk to the building's occupants. Both assessments concluded the current concentrations in indoor air does not pose a human health risk under the current commercial/industrial use of Building 503; however, subslab soil gas concentrations represent a potential ongoing vapor intrusion source. It was recommended that indoor air sampling be conducted periodically to confirm indoor air concentrations pose no unacceptable risk.

Additionally, an ESD to the Site 39 ROD was completed in September 2015 to document that the previous RI did not contain a VI evaluation which identified contaminants in soil gas beneath Building 503 that could pose a risk to future residents. Therefore, a LUC was needed to prevent residential use of Building 503 until contaminants in groundwater is remediated. The ESD was required to document the Institutional Controls (ICs) to restrict residential use as well as monitor for VI.

3.1.7.5 Land Use Controls

A revised Final LUC Remedial Design for Site 39 was provided to the NAS Patuxent River Department of Public Works in November 2015 and presents information on how the LUC portion of the remedy selected in the ROD for this site will be implemented, maintained and enforced (NAVFAC, 2015). The ROD for Site 39 requires the following performance objectives for the LUC remedy to be implemented at Site 39 and to be incorporated into the deed and other LUC mechanisms:

- Prevent use of shallow groundwater at Site 39 until risk levels are acceptable and cleanup levels are achieved;
- Ensure that any construction activities and base operations do not interfere with required monitoring at the site;
- Ensure that any proposed changes in land use are evaluated in terms of exposure pathways and risks; and
- Prevent residential use of the site;

Actions to be conducted consist of the following:

• Prohibit potable use of groundwater beneath and immediately downgradient of the site; and

• Performance monitoring to assess the performance of the technology and track the reduction of chlorinated VOC concentrations and continue for a 3-year period or until cleanup is achieved and acceptable risk levels are attained.

Munitions Response Sites

4.1 Site Descriptions

4.1.1 UXO-01—Historical Munitions Disposal Area (Strike Beach)

Site No.	Relative Risk	Desktop Evaluation	PA/SI	RI/FS	PRAP	ROD	RD	RA	LTM	IRA	Response Complete
UXO01	High		2010- 2013	2015- 2022	2023	2024				2018- 2019	

4.1.1.1 Site Location

Historical Munitions Disposal Area (UXO-01) (also known as Strike Beach and SWMU 51 – Site 10 Ordnance Disposal at Strike Area) includes the known disposal area along the seawalls of the Chesapeake Basin and a former pier that was located on base property a few hundred feet south of the basin, as well as a portion of the privately owned beach south of the installation fence that is part of the Cedar Cove subdivision (Figure 4). The privately owned beach is separated from the NAS Patuxent River to the north by Pine Hill Run, which drains into the Chesapeake Bay. The adjacent residential community, Cedar Cove, has approximately 200 homes. Currently, the beach is used for recreational activities by community residents.

The shoreline of the beach initially planned for the terrestrial UXO-01 investigation is approximately 1,325 feet long, varies from approximately 40 feet to 150 feet wide, and encompasses a total area of approximately 86,000 square feet. The terrestrial investigation extended to the area exposed during low tide. The addition of the community's stone revetment project area at the southern end of the investigation area added approximately 630 feet of shoreline with an additional area of 43,560 square feet. In total, the terrestrial geophysical investigation included approximately 1,955 feet of shoreline occupying approximately 129,560 square feet (3 acres).

The underwater area included in the UXO-01 investigation consists of approximately 16 acres located approximately 0.5 mile south of the Chesapeake Basin. Water depths are generally shallow ranging from 0 to approximately 12 feet mean lower low water. The marine portion of the investigation is bounded on the north by the NAS Patuxent River property boundary and on the south by the Cedar Cove Subdivision. The area is bounded on the west by the high tide water mark and extends approximately 600 feet into the Chesapeake Bay. The intention was to have the marine survey overlap into the terrestrial survey area so that there would be complete coverage in the near shore area (i.e., no unsurveyed area between the two).

4.1.1.2 History

From approximately 1954 to 1974, NAS Patuxent River personnel discarded a variety of excess munitions, both live and inert, into the Chesapeake Bay. At that time, it was a standard safety practice to dispose of old munitions into open water. This practice was halted at NAS Patuxent River in 1974.

Ordnance was reportedly discarded into the Chesapeake Bay from two locations at NAS Patuxent River:

- Along the seawalls of the former seaplane basin (the "Chesapeake Basin" as shown on **Figure 2**) that extend approximately 700 feet into the Chesapeake Bay. Based on the locations where discarded munitions have been recovered during past efforts, the majority of the munitions were discarded inside the seaplane basin.
- A pier, located approximately 350 feet south of the former seaplane basin and extending about 50 feet into the bay (**Figure 2**), which no longer exists. However, the evidence for this disposal location is anecdotal (Lateulere and LaFleur, 1992).

Over time, the munitions items disposed into the water were moved by tides and currents and eventually some items started washing up on the shoreline both within and beyond the base boundary near where the items were originally discarded.

NAS Patuxent River has been responding to the appearance of munitions and debris along the shoreline in and around the Historic Munitions Disposal Area for over 30 years. Reportedly, a recreational diver discovered munitions in the former seaplane basin in the spring of 1977 (Karson, 1988). From 1977 to 1993, the Navy conducted periodic surveys and cleanup of the former sea plane basin and nearby beaches, including sweeps by divers as far as 300 feet offshore.

4.1.1.3 Actions Performed

The four major munitions recovery sweeps conducted in 1977, 1979, 1987, and 1991 recovered a large variety of munitions types ranging from .50 caliber rounds to 1000-pound bombs. The majority of larger items were recovered in the first two sweeps, and most of the larger items were inert. The items recovered from the initial recovery sweep were disposed at NAS Patuxent River in 1978, and at offsite locations thereafter (i.e., Bloodsworth Island Range, Pumpkin Neck Annex of Naval Surface Warfare Center, and Naval Surface Warfare Center Dahlgren Division, as shown on Table 2-1). In November 1978, the seaplane basin was designated an Explosive Hazard Area due to the remaining items and the difficulty and uncertainty of recovering all of them (NAS Patuxent River, 1978; Lateulere and LaFleur, 1992).

According to the survey reports, poor visibility, large concentrations of scrap metal, and the presence of jellyfish made diving recovery of munitions items difficult. Nonetheless, the sweeps recovered most of the larger munitions and significantly reduced the amount of smaller munitions washing up on the beach, reducing the amount recovered during visual sweeps from approximately 100 pounds per month in 1985 to 150 pounds per year in 1992 (Lateulere and LaFleur, 1992).

In 2010, as part of a site inspection for UXO-01, geophysical investigations were performed to determine the potential presence or suggested absence of MEC along a portion of a privately owned beach and in the sediment in the underwater environment to a distance of approximately 600 feet from the shoreline. These investigations included a terrestrial digital geophysical mapping (DGM) survey and a marine hydrographic and geophysical survey using three methods: 1) bathymetric survey using a multi-beam ecosounder and a single-beam ecosounder; 2) marine gradiometer array; and 3) a towed electromagnetic induction array. Results of the surveying identified hundreds of terrestrial and marine geophysical anomalies. However, it was not possible to determine whether the sources of the geophysical anomalies are munitions-related items without visual confirmation.

4.1.1.4 Current Status

A Final SI report was completed for UXO-01 in July 2013. In October 2014, the Navy in agreement with EPA and MDE split up the land and water portions for UXO-01. UXO-01 was redefined as comprising of the land portion only and the near-shore water portion was incorporated into MRP Site UXO-03, Former Water Ranges, which includes the waters around NAS Patuxent River. A revised Explosive Safety Submittal (ESS) and revised EE/CA for UXO-01 were completed in February 2018 to remove use of Advanced Geophysical Classification (AGC) geophysical techniques and replace with regular electromagnetic or EM geophysical techniques. This decision was made by the Navy so 100% anomaly removal could be performed instead of selected anomalies using AGC. An action memorandum was signed for the NTCRA doing 100% anomaly removal in May 2018. A public meeting was held with the Navy, local community, and residences in September 2018. The NTCRA was completed between October 2018 and December 2018. No MEC items or Material Potentially Presenting an Explosive Hazard (MPPEH) were discovered in the land portion of UXO-01. The construction closeout report for the NTCRA was completed in April 2020. The RI/FS report was finalized in March 2022 with EPA's recommendations for ICs, including Five-Year Reviews, community outreach, notification, and education. The PRAP for UXO-01 was completed in March 2023 and a public meeting was held on March 8, 2023. Currently, the Navy is working on comments received by EPA on the draft ROD.

Site No.	Relative Risk	Desktop Evaluation	PA/SI	RI/FS	PRAP	ROD	RD	RA	LTM	IRA	Response Complete
UXO-02 OU-1 Former Pistol Range	Medium		2010- 2013	2015- 2024	2025	2026				2020- 2021	
UXO-02 OU-2 Former Skeet Ranges	Medium		2010- 2013	2016- 2024	TBD	TBD				TBD	

4.1.2 UXO-02—Former Pistol Range (OU-1)/Former Skeet Ranges (OU-2)

4.1.2.1 Site Location

UXO-02 consists of three former Small Arms Ranges (SARs), including one former Pistol Range and two former Skeet Ranges, all located in the northwest portion of the NAS (Figure 4).

4.1.2.2 History

The former Pistol Range was reportedly used for training between approximately 1943 and 1993. It is located immediately north of the intersection of Cedar Point Road and Sully Road. The two former Skeet Ranges are located just north of the former Pistol Range, between the Engine Test Cell Facility to the east and the Patuxent River to the west. Review of historical aerial photographs suggests use of the former Skeet Ranges began after 1943 and before 1952 (a semicircular feature for skeet range shooting positions is visible on the 1952 aerial but not on the 1943 aerial). The firing lines are visible on a 1964 aerial photograph, but appeared overgrown at that time, and use of the former Skeet Ranges purportedly terminated by the time the 1984 aerial photograph was taken. There are no areas of archaeological or historical importance at the sites, and neither site is currently in use.

4.1.2.3 Actions Performed

A report by General Physics Corporation (General Physics) (General Physics, 1996) references a sampling event at the former Pistol Range that was conducted by the Navy on May 26, 1995. Five shallow soil samples were reportedly collected and analyzed for 11 metals using the Toxicity Characteristic Leaching Procedure (TCLP).

Two samples collected from the primary impact berm had TCLP lead concentrations of 540 and 600 parts per million (ppm). TCLP concentrations for all other metals were either less than or slightly exceeding the detection limits.

In 1996, General Physics performed a field investigation to characterize leachable lead in soil and groundwater at the NAS Patuxent River SARs, including the former Pistol Range included in this SI and a former rifle range previously located along the opposite side of Sully Road (General Physics, 1996).

Total lead concentrations detected in soil at the former Pistol Range ranged from 8.65 to 21,600 milligrams per kilogram (mg/kg). Of the 10 sample locations in 1996, six locations had total lead concentrations (ranging from 940 mg/kg to 21,600 mg/kg) greater than the human health screening criterion of 400 mg/kg, and two of these locations had TCLP lead concentrations greater than the TCLP limit of 5,000 micrograms per liter (μ g/L) (112,000 μ g/L at P-SC-03 and 188,000 μ g/L at P-SC-04). These six sample locations were on the primary impact berm and the low berm that ran along the front of the primary impact berm.

Two of the five samples analyzed for lead via SPLP had detectable lead concentrations in the extract (311 μ g/L at P-SC-03 and 266 μ g/L at P-SC-04). These were the same samples that exceeded the TCLP limit.

Total lead concentrations in groundwater samples from 1996 ranged from 6.05 to 49.5 μ g/L. Dissolved lead concentrations ranged from below the quantitation limit to 5.68 μ g/L. The report concluded that, based on the groundwater and SPLP results, there is no evidence of significant current or potential groundwater impact at either site.

In 2010, as part of a site inspection for UXO-02, surface soil and subsurface soil samples were collected from the former Pistol Range and analyzed for lead. Surface soil samples only were collected at the former Skeet Ranges

and analyzed for lead only, or lead and PAHs. The analytical data were evaluated by comparison to EPA risk-based human health screening levels (surface and subsurface soil data) and ecological screening levels (surface soil data only). Subsurface soil data were not evaluated for ecological risk because there is not a complete exposure pathway for ecological receptors. In addition, analytical data exceeding EPA screening levels were compared to the NAS Patuxent River BTVs for soil (CH2M HILL, 2008).

4.1.2.4 Current Status

The Final SI report was completed for UXO-02 in July 2013. In May 2013, the Navy and EPA agree to split the former Pistol Range and Skeet ranges into separate operable units under UXO-02 to accelerate restoration of the former Pistol Range. EPA agreed with the proposal and replied to the Navy's email in a letter dated June 10, 2013. The former Pistol Range became OU-01 and the former skeet ranges became OU-2. At the request of EPA, a technical memorandum using available site data was completed in December 2013 to evaluate the leachability of lead in soils to groundwater at the former pistol range (OU-1). After discussions with EPA and EPA technical reviewers, it was decided that impacts to groundwater from the lead in the soil is unknown and additional groundwater characterization will need to be performed. The work plan for additional soil and groundwater characterization as part of the RI for the Pistol Range was completed in May 2018. RI fieldwork consisting of soil sampling at OU-1 was completed in June 2018. The UFP-SAP for additional soil and groundwater characterization as part of the RI for former skeet ranges (OU-2) was completed in July 2018. The final EE/CA for a NTCRA at the former pistol range (OU-1) was complete in March 2020 followed by the signed Action Memorandum for the NTCRA in April 2020. The NTCRA at the former pistol range (OU-1) was completed in July 2021. Currently, new monitoring wells were installed in February 2023 and will be sampled for two rounds to assess the groundwater beneath the former pistol range (OU-1). The RI fieldwork at the former skeet ranges (OU-2) was completed in June 2020 after the installation of new groundwater monitoring wells and two rounds of groundwater sampling. The final RI report for the former skeet ranges (OU-2) was completed in June 2023. A EE/CA is in progress to evaluate remedial alternatives for the soil at the skeet ranges.

Site No.	Relative Risk	Desktop Evaluation	PA/SI	RI/FS	PRAP	ROD	RD	RA	LTM	IRA	Response Complete
UXO- 03			2012- 2016	2023- 2025							

4.1.3 UXO-03—Former Water Ranges

4.1.3.1 Site Location and History

UXO-03 consists of five separate former water ranges in and around the vicinity of NAS Patuxent River. Figure 5 shows the approximate location of the ranges. The following information on site location and history of these five ranges is taken from the PA (Tetra Tech, 2012). The Expanded PA completed in 2013 for NAS Patuxent River Ranges gives a more accurate history of the five ranges (CH2M HILL, 2013a).

Gunnery Ranges

The location of the Gunnery Ranges/Gun Testing Station was identified at the southeast corner of the facility near the Chesapeake Bay during site walks performed by Tetra Tech. A circular gun turret mounted on the ground was proved onsite. In a document from January 10, 1945 (author and date are unknown), seven 2-pile markers at 100-foot intervals were constructed for proving guns from airplanes over the Chesapeake Bay. Three of these pile markers currently exist onsite. No further details have been provided on this range; however, the firing fan from the activities on this range can be approximated as shown in a document from 1945. MEC is not suspected to be present at the former Gunnery Range, but there is the potential for MC to be present in the sediment.

Sharp's Island Range

In 1945, a Bombing and Strafing Target was established at Sharp's Island in the Chesapeake Bay. This site is no longer used, and Sharp's Island is currently underwater. Only structures that remain today are some of the pylons constructed for the targets. The entire area encompassed by the Sharp's Island Range is suspected to contain MEC. There is also potential for MC to be present in the sediment.

Kent Island Range

Bloody Point off Kent Island was used for torpedo proofing from July 6, 1944 to January 22, 1946. The entire area encompassed by the Kent Island Range is suspected to contain MEC. There is also the potential for MC to be present in the sediment.

Barren Island Range

An area between Cedar Point Lighthouse and Barren Island was reportedly used by aircraft for underwater detonations of explosive charges. These tests were conducted by various naval ordnance laboratories for tests of explosive charges ranging from 1 pound to 10,000 pounds. The known uses occurred between 1948 into the 1980s. The entire underwater area encompassed by the Barren Island Range is suspected to contain MEC. There is also the potential for MC to be present in the sediment.

Piney Point Range

The Piney Point Range is located in the Potomac River near Piney Point Maryland. The Piney Point Range was used for anti-torpedo work and torpedo testing. Operations began during September 1940. The Ranges was originally used for testing torpedoes constructed in a factory in Alexandria, Virginia. The "line-of-fire" was from a floating barge located approximately one and a quarter mile due south of Piney Point, halfway out in the channel, and paralleling the coast to Point Lookout. From Piney Point to Point Lookout the Piney Point Range included approximately half the channel. The purpose of the Piney Point facility was to test whether torpedoes could hold straight course. Torpedoes were transported to Piney Point where they were fitted with dummy heads, fired from boats or planes, and retrieved by men on tenders. Some torpedoes sunk to the river bottom and were not retrieved. The Torpedo Facility closed in 1954. The entire area encompassed by the Piney Point Range is suspected to contain MEC. There is also the potential for MC to be present in the sediment.

4.1.3.2 Actions Performed

An initial PA was completed in January 2012 for all the former island ranges in UXO-03 (Tetra Tech, 2012). After the initial PA report was completed, the Navy determined that additional historic research was needed. An Expanded PA Reports were conducted for NAS Patuxent River Ranges and the Navy Recreation Center Solomons Island (CH2M HILL, 2013). The Expanded PA Reports presented the information gathered during additional research associated with the Machine Gun Range and Chesapeake Bay Range, as well as information associated with the Point-No-Point Target, which was not included in the 2012 PA Report. Several sources were researched during the preparation of each Expanded PA to gather additional information associated with the Machine Gun Range and Chesapeake Bay Range, and determine the potential for munitions at the Point-No-Point Range. The Expanded PA included additional research into historical records and personnel interviews., The reports were revised based upon the updated information.

The additional information gathered for the Machine Gun Range and Chesapeake Bay Range did not alter the conclusion presented in the 2012 PA that both ranges were suspected to contain MEC and require further investigation. Based on the information gathered during the Expanded PA for the Point-No-Point Target, it was determined that the vicinity around the target was also suspected to contain MEC and required further investigation.

4.1.3.3 Current Status

Based on the findings of the two Expanded PAs, the Navy completed field work for the SI consisting of DGM surveying with the focus on confirming or denying the presence of anomalies that may be indicative of large amounts of MEC at select underwater sites. The SI report was completed in July 2016 (CH2M HILL, 2016) and the Navy is planning to award funding for the RI effort at the Gunnery Ranges, including the Point-No-Point target, and ranges in the Chesapeake Bay (Figure 6).

4.1.4 UXO-04—Solomons Complex Water Ranges

Site No.	Relative Risk	Desktop Evaluation	PA/SI	RI/FS	PRAP	ROD	RD	RA	LTM	IRA	Response Complete
UXO-04			2012- 2025								

4.1.4.1 Site Location and History

UXO-04 consists of four separate former water ranges in and around the vicinity of NRC Solmons in the Patuxent River. Figure 6 shows the approximate location of the ranges. The following information on site location and history of these four ranges is taken from the PA (Tetra Tech, 2012). The Preliminary Draft Expanded PA completed in 2013 for NAS Patuxent River Ranges gives a more accurate history of the four ranges (CH2M HILL, 2013a).

Acoustic Courses

The Acoustic Division (C-3), part of the former Countermeasures Department for U.S. Naval Mine Warfare Test Station (NMWTS), developed and tested devices for triggering acoustic mines. These included: hammer-boxes and parallel pipe gear, both of which generated substantial underwater noise intended to trigger mine-firing mechanisms by simulating ship noises; grenade sweeps, which used strings of grenades and later TNT charges of precisely graded amounts detonated at precise intervals; hydraulic sirens; modified concrete vibration machines; a towed water-displacement device; and modulation projects for special control equipment. In September 1943, an acoustic barge (YS-102) was permanently anchored at NMWTS for testing underwater ordnance. The YS-102 was principally used for test work in connection with acoustic mine mechanisms. The Acoustic Course was also used by the Torpedo Test division of the former Underwater Weapons Department.

Former Torpedo Range and Explosive Test Areas

Several areas of the Patuxent River and the Chesapeake Bay (**Figure 6**) have been historically designated as torpedo ranges and explosive test areas for NMWTS and later for Naval Surface Weapons Center (NSWC). The David Taylor Naval Ship Research and Development Center, Explosive Ordnance Disposal Detachment, and the Norfolk Naval Shipyard also used these explosive test areas at times. Explosive charges were used to study the effects of explosive shock on underwater ordnance and the minimum distance for spacing mines to avoid propagating detonations. Torpedo testing was done to evaluate whether torpedoes were acceptable for deployment with the fleet, including whether torpedoes could hold a straight line when fired. Known operations conducted included detonation of high explosives and work with torpedoes, mines, depth charges, K-Guns, and Gatling guns. Torpedo testing ended in the early 1950s, while explosive testing continued until the 1980s.

Solomons Complex used various portions of the Patuxent River, from Sandy Point to Prison Point, for explosive testing from 1941 to the 1980s. Multiple changes in boundary descriptions for restricted or danger areas throughout this stretch of the river were published in Notices to Mariners. In 1941, the Patuxent River between Sandy Point and Broomes Island was designated as a restricted area and the first known explosive test area to support Naval Mine Warfare Test Station was established. In 1944, the controlled area was extended 4 miles farther north to Prison Point.

In 1976, several hundred ordnance pieces were recovered from the Patuxent River by explosive ordnance disposal divers. In 1979, when the moratorium on underwater explosive testing in the Chesapeake Bay and its tributaries was lifted, Naval Material Command Instruction 8550.1 imposed a maximum charge weight limit of 150 pounds in the Patuxent River explosive testing area. After the Solomons Complex was disestablished as a field station for the White Oak Naval Ordnance Laboratory in 1982, the David Taylor Naval Ship Research and Development Center continued conducting underwater explosion tests in the Chesapeake Bay. In February 1988, a moratorium was placed on underwater explosive testing in the Chesapeake Bay and its tributaries (including the Patuxent River).

Air Drop and Test Runs Ranges

From 1941 to 1982, the Air Drop and Test Run Ranges were used to conduct air-to-water studies of aircraftlaunched weapons, including air ballistics, water entry, and underwater performance. Inert ordnance was dropped from airplanes (provided by NAS Patuxent River). After the drops were made, surface craft with divers and locating equipment recovered the ordnance and brought it back to the shore-based laboratories for study. Several platforms were constructed in the Chesapeake Bay and Patuxent River from which to observe and photograph high-speed air drops. Ordnance tested included mines, bombs, anti-submarine warfare weapons, and sound buoys (sonobuoys). Both live and inert ordnance was tested.

Mine Warfare Area

In January of 1943, the first service testing of mines was begun at NMWTS in response to heavy use of underwater mines by the Germans during World War II. The mission of the mine program was to test mines for service, report results of tests to the Bureau of Ordnance, recommend service use of the mine in question, and return mines or components that failed to operate properly to the Naval Ordnance Laboratory for examination. The Mine Warfare Area near Pier 2 at NRC Solomons was used between 1943 and 1945.

4.1.4.2 Actions Performed

An initial PA was completed in January 2012 for all the former island ranges in UXO-04 (Tetra Tech, 2012). After the initial PA report was completed, the Navy determined that additional historic research was needed. An Expanded PA Reports were conducted for the Former Water Ranges at the Solomons Complex (NRC Solomons) (CH2M HILL, 2013a). The Expanded PA Reports presented the information gathered during additional research associated with all four of these ranges. The Expanded PA included additional research into historical records and personnel interviews. The reports were revised based upon the updated information.

4.1.4.3 Current Status

Based on the findings of the two Expanded PAs, the Navy is planning for the SI consisting of DGM surveying with the focus on confirming or denying the presence of anomalies that may be indicative of MEC at these underwater sites. The SI fieldwork is tentatively scheduled to be started in April 2024 after the work plans have been reviewed and approved.

Site Management Schedules

Table 1 presents a summary of the site schedules for the NAS. The dates presented in the schedules are subject to funding constraints imposed by Congress. The dates shown in Table 1 are based upon FY 2023 and beyond budget planning information. Should these funding appropriations be changed, there will be adjustments to the site schedules. In accordance with Section 12 of the FFA, the Navy, EPA and MDE meet to set milestones (i.e., annual Tier I Team goals) based upon available funding and other circumstances. These milestones are reflected in the schedules presented in the annual SMP updates and documented in annual Tier I Team goals submitted to Tier II. The NAS Patuxent River Tier I Partnering Team has determined that the most effective way to document changes to these goals is through revision of Tier I Team goals during the fiscal year versus submission of a formal revised SMP. This approach allows for more timely concurrence of the Navy, EPA and MDE in view of frequent schedule changes that result from numerous external factors not controlled by the Tier I Team. Schedule information and feedback are obtained from the public at regularly scheduled Restoration Advisory Board meetings.

References

CH2M HILL, 2023a. Draft Semiannual Post-Closure Monitoring Report for Sites 1/12, Naval Air Station Patuxent River, Maryland. August.

CH2M HILL, 2023b. Draft Semiannual Post-Closure Monitoring Report for Site 11, Naval Air Station Patuxent River, Maryland. August.

CH2M HILL, 2022. Final Site Management Plan – September 2022 Update, Naval Air Station Patuxent River, Maryland. September.

CH2M HILL. 2016. Site Inspection Report – Water Ranges Associated with Naval Air Station Patuxent River, St. Mary's County, Maryland and Navy Recreation Center Solomons Island, Solomons Island, Maryland. July.

CH2M HILL. 2013a. Preliminary Draft Expanded Preliminary Assessment Munitions Response Program – Water Ranges at Solomons Complex, Calvert County, Maryland. November.

CH2M HILL. 2013b. Draft Multiple Munitions Response Sites Expanded Preliminary Assessment, Naval Air Station Patuxent River, St. Mary's County, Maryland. September.

CH2M HILL. 2011a. Final Revision 1, Land-Use Control Remedial Design, Site 1 – Fishing Point Landfill and Site 12 – Landfill Behind the Rifle Range, Naval Air Station Patuxent River, St. Mary's County, Maryland. June.

CH2M HILL. 2011b. Final Revision 1, Land-Use Control Remedial Design, Site 6 – Bohneyard Site, Naval Air Station Patuxent River, St. Mary's County, Maryland. June.

CH2M HILL. 2011c. Final Revision 1, Land-Use Control Remedial Design, Site 11 – Former Sanitary Landfill, Naval Air Station Patuxent River, St. Mary's County, Maryland. June.

CH2M HILL. 2011d. Final Revision 1, Land-Use Control Remedial Design, Site 17 – Pesticide Shop, Naval Air Station Patuxent River, St. Mary's County, Maryland. June.

CH2M HILL, 2010. Post Closure Operation and Maintenance, Site 11, Former and Current Landfills, Naval Air Station Patuxent River, St. Mary's County, Maryland. July.

CH2M HILL, 2005. Final Closeout Report Interim Remedial Action Sites 48, 49 and 50, Naval Air Station Patuxent River, Maryland. April.

CH2M HILL, 2004. *Evaluation and Recommended Disposition of IR Sites 1 and 12 Landfill Gas Vents*. Technical memorandum prepared for NAVFAC Washington, March.

CH2M HILL, 1990. Final Engineering Evaluation and Cost Analysis Report for NACIP Sites 17 and 28, Naval Air Station Patuxent River, Maryland. Volume 1 of 2. March.

Department of the Navy , March 2006. *Guidance to Documenting Milestones throughout the Site Closure Process, User's Guide:* UG-2072-ENV. Naval Facilities Engineering Service Center.

Fred C. Hart Associates, Inc., March 1984. Initial Assessment Study, Naval Air Station Patuxent River, Maryland.

A.T. Kearney, Incorporated and the Earth Technology Corporation, March 1989. RCRA Facility Assessment Revised Phase II Report, Patuxent Naval Air Station, Patuxent River, Maryland.

NAVFAC, 2015. Land-Use Control Remedial Design, Site 39 - Waste Perchlorethylene Storage Area (Building 503) Amendment 1, Naval Air Station Patuxent River, St. Mary's County, Maryland. November.

Tetra Tech, January 2012. Preliminary Assessment for Munitions Response Program. Naval Air Station Patuxent River, Maryland.

USEPA. 2014. USEPA Review and Concurrence Letter on *2013 Five-Year Review Report*, Naval Air Station Patuxent River, St. Mary's County, Maryland. April.

USEPA. 2019. USEPA Review and Concurrence Letter on *Final Five-Year Review Report - March 2019*, Naval Air Station Patuxent River, St. Mary's County, Maryland. April.

U.S. Department of Health and Human Services, Agency for Toxic Substances and Disease Registry (ATSDR), August 1997. *Public Health Assessment for Naval Air Station Patuxent River (a/k/a Patuxent Naval Air Station) Patuxent, St. Mary's County, Maryland*.

Tables

Table 1. ER Sites Relative Risk Rank and Schedule Summary

NAS Patuxent River, Maryland

Site No.	Operable Unit	Relative Risk	Desktop Evaluation	PA/SI	RI/FS	PRAP	ROD	RD	RA	LTM	IRA	Remedy In Place	Response Complete	Com
Active Sit	es (7 Sites)													
9	OU-1	High			2010-2025	2026	2027	2027	2028	2028		2027		OU-1 for Chlorinated VOCs in groundwater; diso groundwater from the Basewide PA/SI for PFAS performed to assess vapor intrusion for RI
9	OU-2	High			2010-2026	2026	2027	TBD	TBD					OU-2 for soil, sediment, and surface water; pre-
21 23		Medium Medium		2011-2012	2012-2024 2011-2024	2025 2025	2026 2026	TBD for GW	TBD for GW		2018-2019 for soil 2021-2022 for soil	2019-Soil, TBD-GW		Chlorinated VOCs and naphthalene in groundwa completed; additional well installation and grou IRA for soil contaminants completed in June 202 performed for RI
34	0U-1	High			2010-2024	2025	2026				1997		TBD (minus	OU-1 is for all non-PFAS site media; additioanl g
34	OU-2	High			2020-2025	TBD	TBD				TBD for soil		PFAS)	OU-2 is for all PFAS site media; PFAS investigati
55		High			2013-2024	2025	2026				2017 for soil			IRA completed for PCBs in May 2017. Additiona groundwater completed in February 2020.
56		High			2015-2025	TBD	TBD				TBD for soil			RI in progress. PCBs in soil will need an IRA. PFA LHA; additional soil sampling to be performed for
Remedy I	n Place Sites (8 Sites)												
1	0U-1	NA			1998	1999	2000	2002	2003	2001- 2006, 2010-		2005		Long Term Monitoring of groundwater/Operati
6	0U-1	NA			1996	1999	1999	2000	2001	NA		2001		Inspection/Operation Maintenance of Parking L
11	0U-1	NA				1996	1996	1997	1997	1997-2008		2000		Inspection/Operation Maintenance of Landfill C
11	OU-2	High			2003-2008	2008	2008	2002	2002	2009-		2008		Long Term Monitoring of groundwater/Operati
12 17	OU-1 OU-1	NA NA			1998 1991-1998	1999 1998	2000 1998, 2001	2002 1998	2003 1999-2001	2001- NA		2005 2000	2002	Long Term Monitoring of groundwater/Operationspection/Operation Maintenance of Soil Cove
	00-1												2002	ROD signed in June 2017. RD completed. Reme
31 39		NA		2004-2007	2012-2016	2016 2007	2017 2007	2017	2017	2018- 2009-	2007 for Soil	2017-GW		EVO injection completed in May 2023 for groun 1st injection in 2009, 2nd injection in 2014, 3rd
39		NA			2005-2007	2007	2007	2008, 2013	2009, 2014	2009-		2009, 2014		Effectiveness 2009-2013 and 2015-2021 and on
•	Complete Site													
1	OU-2	High				2005	2005	2006	2006-2008			2008	2008	Response Complete via No Action Record of De
2		Medium		2005 2000	2011-2015	2015	2015				2012 2014		2015	Response Complete via No Action Record of De
3		High		2005-2006	2010-2015	2015	2015				2012-2014 2003-2006,		2015	Response Complete via No Further Action Reco
4/5	0U-1	High			2002-2014	2014	2015				2011-2013		2015	Response Complete via No Further Action Reco
4/5	OU-2	High			2002-2008	2009	2009						2009	Response Complete via No Action Record of De
4/5	OU-3	High			2002-2008	2009	2009						2009	Response Complete via No Further Action Reco
4/5	OU-4	High			2002-2008	2009	2009				2002 2006		2009	Response Complete via No Further Action Reco
4/5	OU-5	High			2002-2012	2012	2013				2003-2006, 2011		2013	Response Complete via No Further Action Reco
4/5	OU-6	High			2008	2008	2008						2008	Response Complete via No Action Record of De
6A	0U-1	NA			1996	2004	2004					2004	2004	Response Complete via No-Action Record of De
6/6A	OU-2	Medium			2003-2008	2008	2008				2008		2008	Response Complete via No Action Record of De
12 13	OU-2	NA NA	2002		2004-2005	2005	2005	2006	2006-2008			2008	2009 2002	MDE letter indicating no further investigation re Response Complete via Desktop Evaluation - Au
13		NA	2002	2003-2006									2002	Response Complete via Desktop Evaluation - Ac
15		NA	2003										2003	Response Complete via Desktop Evaluation - Ju
16		NA	2005										2005	Response Complete via Desktop Evaluation - M
17	OU-2	NA			2003-2006	2006	2006	2009	2006-2009			2009	2016	Response Complete via remedial action comple
			2005				_,,,,							completion in 2015. ESD and RACR signed in Se
18		NA NA	2005 2005										2005 2005	Response Complete via Desktop Evaluation - Oc Response Complete via Desktop Evaluation - M
													2005	Response complete vid Desktop Evaluation - M
19 20		NA	2005										2005	Response Complete via Desktop Evaluation - De

omments

discovered PFAS is co-mingled with the VOCs in FAS; additional groundwater sampling to be

pre-FS investigation to be performed prior to the FS

dwater, IRA for debris and LNAPL source soil groundwater sampling to be performed for RI 2022; additional groundwater sampling to be

nl groundwater sampling to be performed for RI

gation in progress onal monitoring of chlorinated VOCs in

PFAS in soil and groundwater not found above the ed for PCBs, TPH-DRO, Naphthalene

ation Maintenance of Landfill Cover

ng Lot Cap

ll Cap

ration Maintenance of Landfill Cap

ration Maintenance of Landfill Cover over

medial action completed for cobalt in soil and 2nd oundwater. Monitoring remedy effectiveness. 3rd injection in 2022; Monitoring Remedy d ongoing

Decsion - September 2008 Decision - July 2015 ecord of Decision - September 2015

ecord of Decision - June 2015

Decision - September 2009 ecord of Decision - September 2009 ecord of Decision - September 2009

ecord of Decision - April 2013

Decsion - September 2008 Decision Amendment - September 2004 Decsion - September 2008 In required - August 2002 ebruary 2006 - July 2003 - May 2005 Ipletion in September 2009 and fish tissue sampling September 2016. - October 2005 - May 2005 - December 2005 - May 2005

Table 1. ER Sites Relative Risk Rank and Schedule Summary

NAS Patuxent River, Maryland

Site No.	Operable Unit	Relative Risk	Desktop Evaluation	PA/SI	RI/FS	PRAP	ROD	RD	RA	LTM	IRA	Remedy In Place	Response Complete	Com
Response	Complete Site	s (Continued	I)											
24		NA			2006	2007	2007						2007	Response Complete via No Action Record of De
25		NA	2006										2006	Response Complete via Desktop Evaluation - Au
27		NA			2001-2003	2003	2003						2003	Response Complete via No Action Record of De
28		Medium			2010-2012	2013	2014	2014	2014-2015				2016	Response Complete via remedial action comple September 2016
29		NA			2006	2007	2007						2007	Response Complete via No Action Record of De
30		NA	2005										2006	Response Complete via Desktop Evaluation - Fe
35		NA	2003										2003	Response Complete via Desktop Evaluation - Oc
36		NA	2002										2002	Response Complete via Desktop Evaluation - Jun
37		NA	2002										2002	Response Complete via Desktop Evaluation with
38		NA	2002										2002	Response Complete via Desktop Evaluation - Au
40		NA	2006										2006	Response Complete via Desktop Evaluation - Fe
41		NA			2004	2005	2005						2005	Response Complete via No Action Record of De
42		NA											2001	Sites 23 and 42 are co-located; investigation will
43		Medium		2008									2008	Response Complete via Expanded Site Investiga
44		Medium		2010-2011									2011	Response Complete via Site Investigation - Mar
45		NA	2003										2004	Response Complete via Desktop Evaluation - Ju
46		NA	2004		2004	2004	2004						2004	Response Complete via No Action Record of De
47		NA		2004-2006									2006	Response Complete via Expanded Site Investiga
48		NA		2002-2003							2004		2005	EE/CA with Decision Document - 2005
49		NA		2002-2003							2004		2005	EE/CA with Decision Document - 2005
50		NA		2002-2003							2004		2005	EE/CA with Decision Document - 2005
52		NA	2005										2005	Response Complete via Desktop Evaluation - Ap
53		NA	2002										2002	Response Complete via Desktop Evaluation - Au
54		NA	2008										2008	Response Complete via Desktop Evaluation - Ma

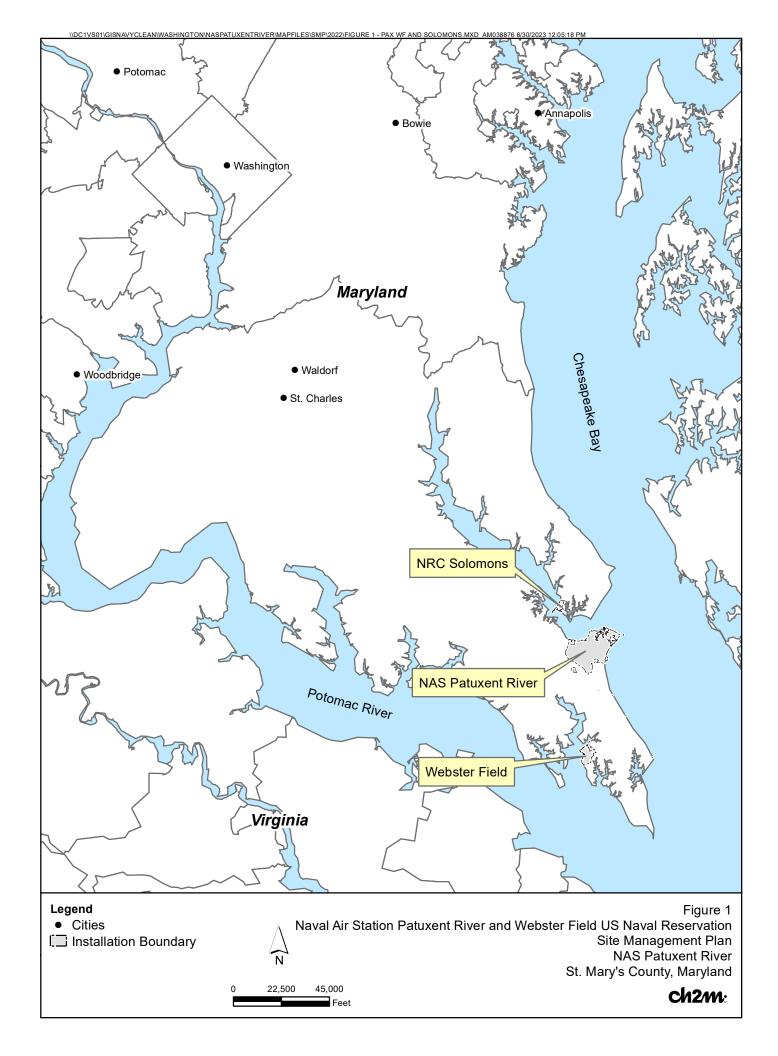
mments

Decsion - October 2007 August 2006 Decision - September 2003 pletion in June 2016. ESD and RACR signed in

Decision - October 2007 - February 2006 - October 2003 - June 2002 with Sampling - November 2002 - August 2002 - February 2006 Decision - Septemer 2005 will occur as part of Site 23 RI tigation - November 2008 March 2011 - June 2004 Decision - Septemer 2004 tigation - February 2006

April 2005 August 2002 March 2008

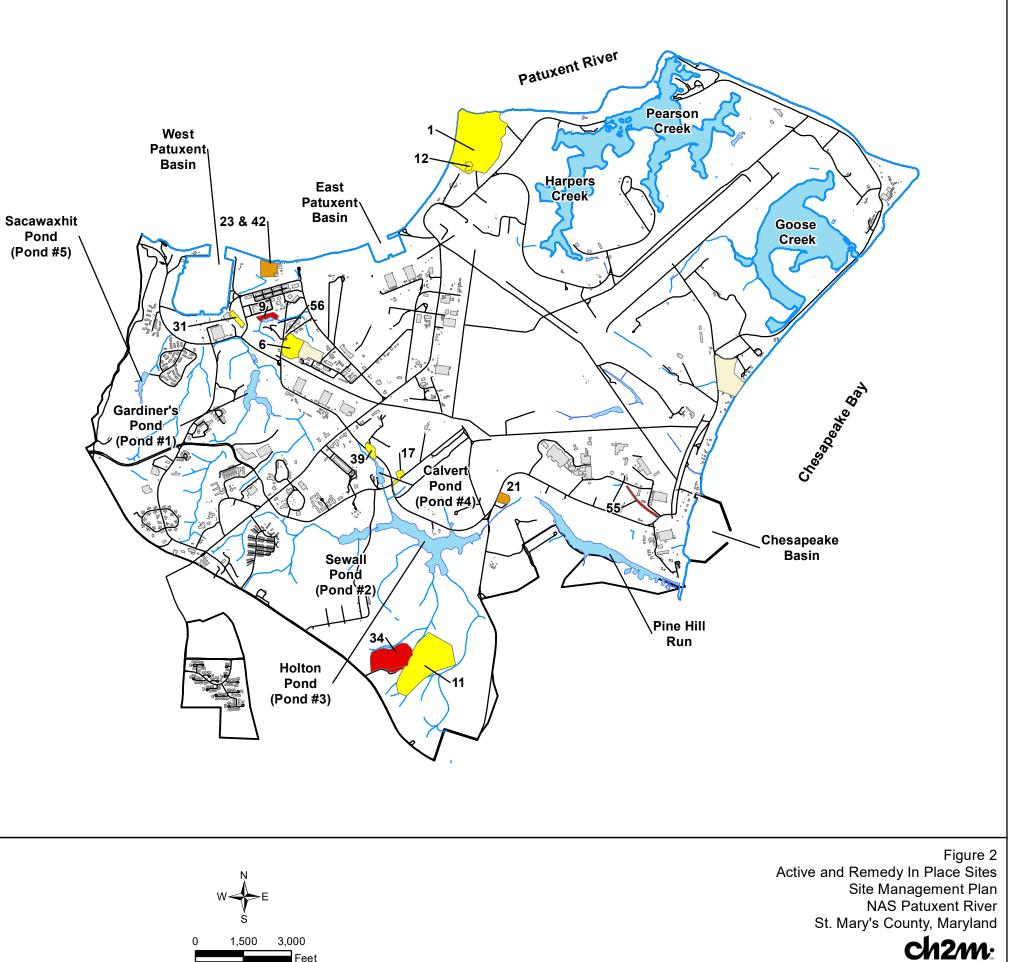
Figures



\\DC1VS01\GISNAVYCLEAN\WASHINGTON\NASPATUXENTRIVER\MAPFILES\SMP\2022\FIGURE 2 - ACTIVE AND REMEDY IN PLACE SITES.MXD AM038876 6/30/2023 12:11:30 PM

Site Number	Operable Unit	Site Name	Area (Acres)	Risk
9	OU-1, OU-2	Former Drum Disposal Area	2.04	High
21		Sludge Drying Beds	2.47	Mediun
23		DPDO Salvage and Recycling Center	5.28	Mediun
34	OU-1, OU-2	Drum Disposal Area	6.92	High
55		Former Hazardous Waste Storage Hut	Unknown	High
56		Hazardous Waste UST	Unknown	High

Remedy in F	Place Sites			
Site Number	Operable Unit	Site Name	Area (Acres)	Risk
1	OU-1	Fishing Point Landfill	65.03	High
6	OU-1	Bohneyard	8.4	Medium
11	OU-1, OU-2	Former Sanitary Landfill	17.23	High
12	OU-1	Landfill behind Rifle Range	1.15	High
17	OU-1	Pesticide Control Shop Building 841	1.63	High
31		Tire Shop Building 307	1.47	High
39		Waste PCE Storage Area Building 503	2.25	High





\\BROOKSIDE\GIS_SHARE\ENBG\00_PROJN\NAVY\CLEAN\WASHINGTON\NASPATUXENTRIVER\MAPFILES\SMP\2017\FIGURE 3 - RESPONSE COMPLETE, NO FURTHER ACTION, AND CLOSED SITES.MXD_CG021858 6/7/2017 10:17:58 AM

Desktop Eva	luations			
Site Number	Operable Unit	Site Name	Area (Acres)	Risk
13		PCB Transformer Spill Area Building 585	0.07	Medium
15		Former Washrack Drainage Way Building 110/111	1.27	Medium
16		Drainage Ditch Buildings 305/306	6.7	Medium
18		Hobby Shop Building 415	0.5	Medium
19		Drainage Ditch Buildings 101/109	1.6	Medium
20		Battery Shop Building 158	0.05	Medium
22		Washrack and Bowser Buildings 115/201	0.29	Medium
25		Solvent Spills at Building 114	0.28	High
30		Paint and Solvent Locker Building 863	0.03	Medium
35		Agricultural Area	1.51	Medium
36		Waste Battery Storage Building 214	0.003	Medium
37		Sand Blasting Area Building 214	0.001	Medium
38		Scrap Storage Building 1811	0.93	Medium
40		Construction Debris Landfill	0.009	Medium
42		Coal Disposal Area Building 604	5.28	Medium
45		Disposal Area	2.01	Medium
52		Communication Towers	Unknown	Medium
53		Waste Flammable Storage Building 1811	0.005	Medium
54		Aircraft Hot Refueling, Building 1644	Unknown	Medium

Site Investig	ations			
Site Number	Operable Unit	Site Name	Area (Acres)	Risk
14		Old Fire Fighting Burn Pad	3.64	High
43		Solid & Probable Liquid Waste Disposal Area	18.07	Medium
44		Fill Area	17.09	Medium
47		Dry Well Building 1354	0.008	High
48		Water Tower Building 519	0.04	High
49		Water Tower Building 520	0.02	High
50		Water Tower Building 521	0.02	High

No Action Re	ecord of Decis	sions		
				.
Site Number	Operable Unit	Site Name	Area (Acres)	Risk
2		Disposal Site near Pond 1	15	High
4/5	OU-6	Hermanville Disposal Site/Disposal Site near Pine Hill Run	76.39/11.44	High
6A	OU-1	Bohneyard	6.00	Medium
27		Construction Debris Disposal Area	7.43	High
29		Carbon Tetrachloride Disposal Area	2.05	High
46		Liquid Spill/Disposal Area	0.76	Medium

No Further A	ction Record	of Decisions		
Site Number	Operable Unit	Site Name	Area (Acres)	Risk
3		Disposal Site near Goose Creek, soil	10	high
4	OU-1	Hermanville Disposal Site	31.46	High
4	OU-2	Hermanville Disposal Site	1.97	High
4	OU-3	Hermanville Disposal Site	16.33	High
4	OU-4	Hermanville Disposal Site	29.23	High
5	OU-5	Disposal Site near Pine Hill Run	11.44	High
6/6A	OU-2	Bohneyard	6.41	Medium
24		Dry Well Building 114	0.01	High
41		Fire Fighting Burn Pad	11.83	High
Action Reco	rd of Decision	S		
Site Number	Operable Unit	Site Name	Area (Acres)	Risk
1	OU-2	Fishing Point Landfill (Area E)	65.03	High
12	OU-2	Landfill behind Rifle Range (Area E)	1.15	High
17	OU-2	Pesticide Control Shop Building 841 (Holton Pond)	1.63	High
28		Transformer Storage Yard	0.32	Medium

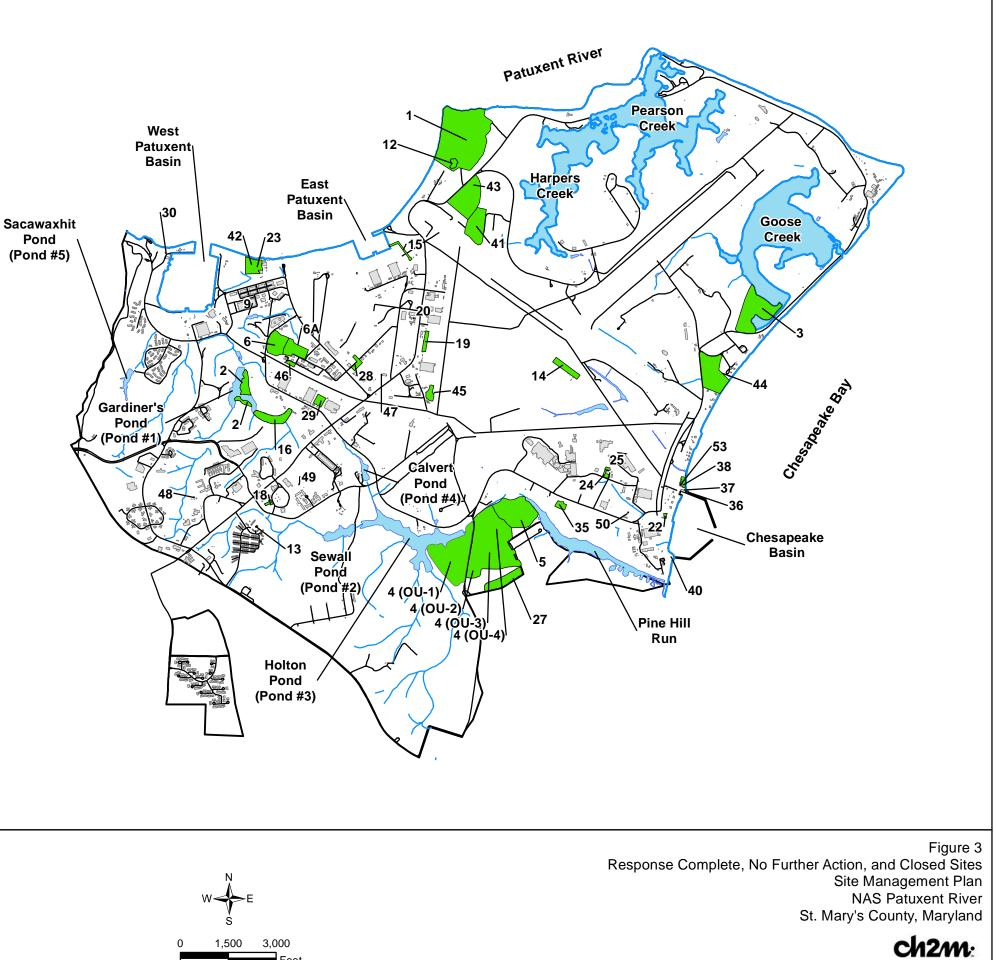
Legend

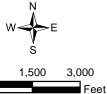
Response Complete Sites

사 Roads

Buildings

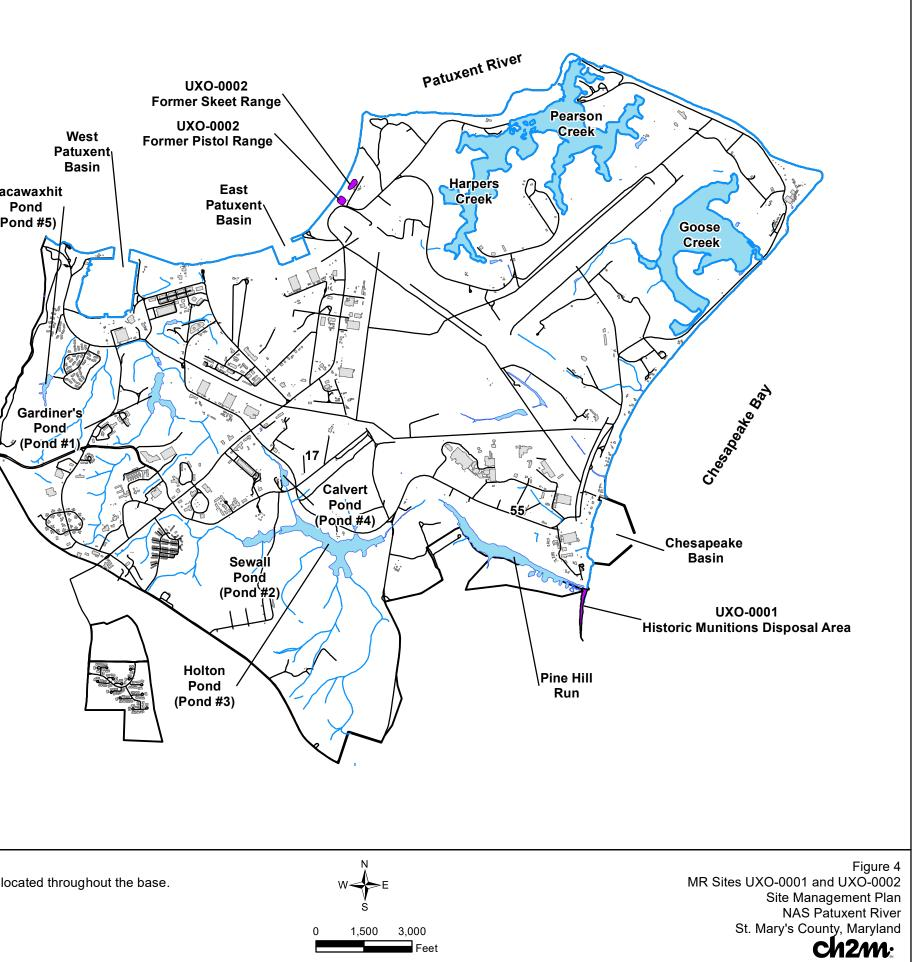
Base Boundary





Note: Communications Towers located throughout the base.

				Basin
				Sacawaxhit Pond (Pond #5)
Munition Resp	onse Sites			174
Site Number	Operable Units	Site Name	Area (Acres)	
UXO-0001		Historic Munitions Disposal Area	2.72	
UXO-0002	OU-1	Former Pistol Range	1.22	



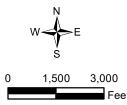


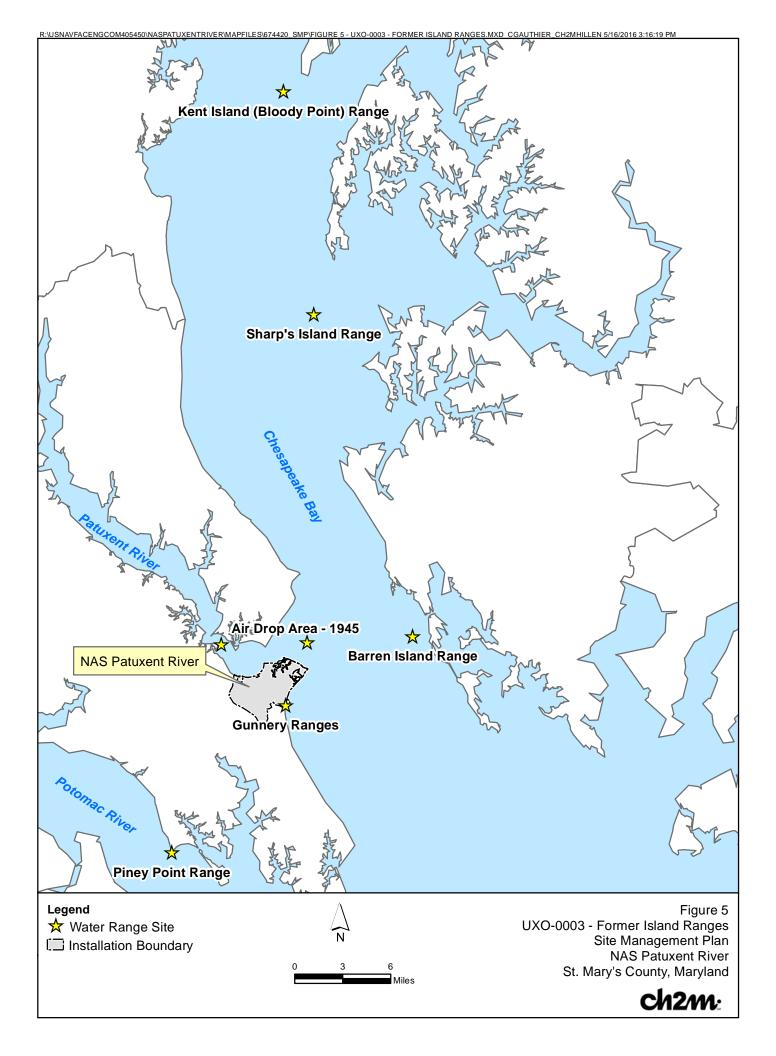
Active Munitions Response Site Buildings

Base Boundary

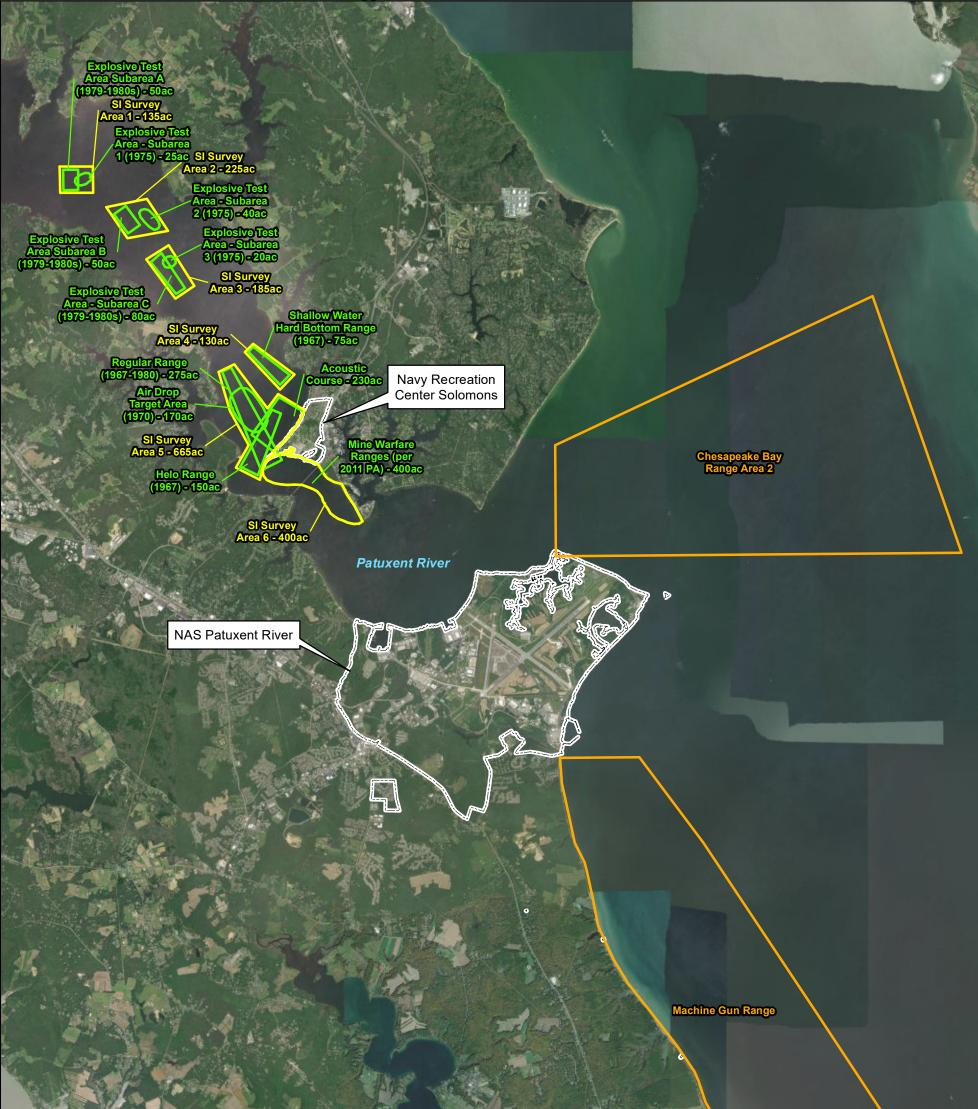
— Roads

Note: Communications Towers located throughout the base. Map updated July 2011.

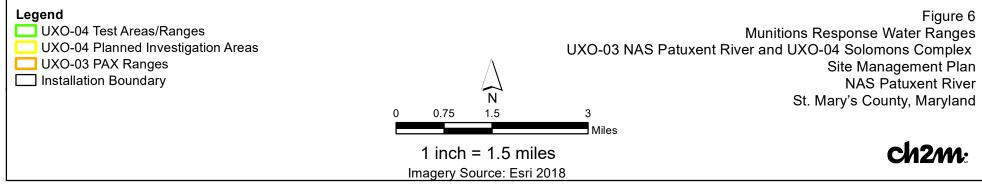




\\DC1VS01\GISNAVYCLEAN\WASHINGTON\NASPATUXENTRIVER\MAPFILES\SMP\2022\FIGURE 6 MUNITIONSRESPONSEWATERRANGES.MXD AM038876 6/30/2023 1:10:50 PM







Appendix A Summaries of Closed Sites

Desktop Evaluation Sites

Summaries of ER Program Sites 13, 15, 16, 18, 19, 20, 22, 25, 30, 35, 36, 37, 38, 40, 42, 45, 52, 53, and 54 which were closed and removed from the ER Program using the desktop evaluation process identified in the FFA, are presented below.

Site No.	OU	Relative Risk	Desktop Evaluation	PA/SI	RI/FS	PRAP	ROD	RD	RA	LTM	IRA	Response Complete
13		NA	2002									2002

Site Location

Site 13 is located in Building 585 in the Carpenter Park area of the southwestern quadrant of the station.

History

Building 585 was used prior to 1981 for the storage of 27 transformers, 24 of which contained PCBs. The transformers were stored on a concrete pad in the building. In 1981, NAS Patuxent River personnel discovered that five of the transformers were leaking. An estimated 1 to 5 gallons of fluid had leaked from the transformers onto the concrete floor of the building interior. The transformers were moved to Building 1496, and facility personnel cleaned the concrete floor.

Actions Performed

Site 13 was included in the IAS study conducted at NAS Patuxent River in 1984. A confirmation study was not conducted for Site 13 because the spill was contained within the building interior. Further action was later recommended because small quantities of the spilled material remained after cleanup.

In 2000, Building 585 was identified by NAS Patuxent River for demolition. An expedited site evaluation was implemented in 2001 to determine whether demolition would pose a human health risk to construction workers, and whether demolition debris had to be handled as hazardous material. This evaluation identified two small adjacent areas of the concrete floor with relatively high concentrations of PCBs.

The PCB-contaminated section of the concrete floor identified in 2001 was remediated in 2002 so that the building debris could be disposed as industrial demolition debris. The initial cleanup action used a solution to extract PCB contamination from the concrete floor. These actions were successful in removing contamination, but were not able to achieve a complete removal below regulatory limits necessary for disposal of construction and demolition debris. Concurrent with the initial cleanup action, further testing occurred to determine if any of the PCB contamination had migrated into soil beneath the concrete slab. The testing indicated that no PCBs had migrated from the floor to soil beneath the concrete slab. Since the initial cleanup action did not achieve the desired cleanup level, the PCB-contaminated portion of the concrete slab was physically removed from the building in September 2002 and disposed off-site in accordance with applicable regulations.

Current Status

Site 13 consists of Building 585, which is not in use, and the site has been closed and removed from the ER Program. As no release of PCBs has occurred to the environment at Site 13, and the PCB-contaminated portion of the concrete floor was removed and properly disposed in accordance with applicable regulations, Site 13 was closed using the Desktop Evaluation (DE) process described in the FFA. The Navy and EPA signed a DE decision document on August 20, 2002 for no further action at Site 13. The MDE provided a 'No Comment' letter on August 13, 2002 in lieu of signing the desktop evaluation document. Consequently, Site 13 has been closed and removed from the ER Program.

Site 15—Former Washrack Drainage Way Building 110/111

Site No.	ου	Relative Risk	Desktop Evaluation	PA/SI	RI/FS	PRAP	ROD	RD	RA	LTM	IRA	Response Complete
15		NA	2003									2003

Site Location

Site 15 is located at the Test Pilot School, to the southeast of the East Patuxent Basin, in the northern portion of the station.

History

The site was used for aircraft cleaning using Turco, an organic solvent that contains aliphatic naphtha. From 1943 to 1970, rinsate from the washrack reportedly drained into an open drainage ditch that discharged to the East Patuxent Basin. In 1970, a stormwater drainage system was installed at the site to eliminate the use of the open drainage ditch, and in 1976, an oil water separator was installed to collect the rinsate. Before installation of the oil water separator, it was reported that approximately 415,800 pounds of solids and 188,600 pounds of petroleum products were estimated to have been discharged to the basin from Site 15.

During the DE study, it was determined that the location of Site 15 was not where it was identified in historic documents that described the ER sites. The actual location of Site 15 was determined to be located on paved surfaces immediately adjacent to the aircraft hangar prior to construction of the current wash rack location that was constructed in the late 1970s or early 1980s.

Actions Performed

Site 15 was included in the IAS study conducted at NAS Patuxent River in 1984. No visible signs of contamination were observed in the drainage ditch or basin during the on-site survey. A confirmation study was recommended for Site 15 based on the potential for sediments in the drainage ditch or basin to be contaminated.

A NACIP Program confirmation study was conducted at Site 15 between 1985 and 1987. With the exception of one slightly elevated lead value, the concentrations of metals detected in the soil samples collected during Phase 1 fall within the ranges typical of soils. Elevated levels of oil and grease were detected at one of the soil sampling locations. No other organic compounds were detected in the soil samples. Elevated concentrations of oil and grease and some SVOCs, slightly elevated concentrations of metals, and low concentrations of some VOCs were detected in sediment samples from the East Patuxent Basin. Low concentrations of oil and grease and some VOCs were detected in surface water samples, and a low concentration of an SVOC was detected in one crab sample.

Current Status

Site 15 is no longer used for cleaning aircraft as it was replaced by the current wash rack. The oil water separator associated with the current wash rack is routinely inspected. The area of Site 15 originally believed to be part of the ER site is now used as an aircraft staging area. The Tier I Partnering Team agreed in December 2003 that no further action was required at Site 15. In lieu of signing the DE document, the EPA provided a letter on December 5, 2003 indicating that no further investigation is required. The MDE provided a No Comment Letter on December 1, 2003 in lieu of signing the DE document. As a result, Site 15 is closed and has been removed from the ER Program.

Site 16—Drainage Ditch Building 305/306

Site No.	OU	Relative Risk	Desktop Evaluation	PA/SI	RI/FS	PRAP	ROD	RD	RA	LTM	IRA	Response Complete
16		NA	2005									2005

Site Location

Site 16 is associated with Hangars 305 and 306 in the northwestern quadrant of the station. In the past, a drainage ditch flowed from the vicinity of the hangar washracks to a ravine that leads to the southeastern end of Pond 1.

History

The vicinity of the site was used for aircraft cleaning and maintenance. From 1943 to 1976, rinsate from the washrack drained into an open drainage ditch connected to Pond 1. The rinsate included Turco, petroleum products, xylene, and toluene. In 1970, a stormwater drainage system was installed to eliminate the use of the open drainage ditch, and in 1976, an oil water separator was installed to collect the rinsate. The quantity of waste generated by washing operations at Site 16 was much less than the quantity generated during similar operations at Building 110/111 (Site 15).

Site 16 was included in the IAS study conducted at NAS Patuxent River in 1984. No visible signs of contamination were observed in the drainage ditch during the on-site survey. The study recommended that a confirmation study be conducted for Site 16 if the confirmation study for Site 15 confirmed a hazard to aquatic life.

Current Status

The drainage ditch at Site 16 still receives surface water runoff, but no disposal activities occur at this site. The oil water separator at the site is routinely inspected. The Navy and EPA signed a DE decision document on May 11, 2005 for no further action at Site 16. The MDE provided a No Comment Letter on July 12, 2005 in lieu of signing the desktop evaluation document. Consequently, Site 16 has been closed and removed from the ER Program.

Site 18—Hobby Shop Building 415

Site No.	OU	Relative Risk	Desktop Evaluation	PA/SI	RI/FS	PRAP	ROD	RD	RA	LTM	IRA	Response Complete
18		NA	2005									2005

Site Location

Site 18 is located in Building 415 in the southwestern quadrant of the station.

History

The building is currently in use and has been used since 1943 for various hobby projects. From 1943 to 1971, small quantities (i.e., less than 1 quart per month) of solvents such as turpentine and paint thinners were reportedly discharged into a drainage ditch leading to a stream that flows into Pond 2. Starting in 1981, the solvents were stored in drums and taken to the Bohneyard (Site 6) or removed by a contractor for off-site disposal in a RCRA-approved landfill.

Actions Performed

Site 18 was included in the IAS study conducted at NAS Patuxent River in 1984. A confirmation study was not recommended for Site 18 because of the small quantities of solvents disposed at the shop.

Current Status

Site 18 is still active as a hobby shop. A DE was completed for Site 18 in 2005 with a recommendation of no further investigation for the site. The Navy and EPA signed the DE decision document on October 27, 2005 for no

further action at Site 18. The MDE provided a 'No Comment' letter on December 14, 2005 in lieu of signing the desktop evaluation document. Consequently, Site 18 has been closed and removed from the ER Program.

Site 19—Drainage	Ditch Buildings	101/109
Dice To Diamage	Dicon Danan 60	x 0 x/ x 0 0

Site No.	OU	Relative Risk	Desktop Evaluation	PA/SI	RI/FS	PRAP	ROD	RD	RA	LTM	IRA	Response Complete
19		NA	2005									2005

Site Location

Site 19 is located at Buildings 101 and 109 in the central portion of the facility, and consists of the drainage ditch from the washracks at the buildings to Pond 3.

History

The site was used for aircraft cleaning and maintenance. From 1943 to 1976, rinsate from the wash rack may have drained to an open drainage ditch. The rinsate included Turco, petroleum products, xylene, and toluene. In 1970, a stormwater drainage system was installed at the site to eliminate the use of the open drainage ditch, and in 1976, an oil water separator was installed to collect the rinsate. The quantity of waste generated by washing operations at Site 19 was much less than the quantity generated during similar operations at Building 110/111 (Site 15).

Actions Performed

Site 19 was included in the IAS conducted at NAS Patuxent River in 1984. No visible signs of contamination were observed in the drainage ditch during the on-site survey. A confirmation study was recommended for Site 19 if the confirmation study for Site 15 confirmed a hazard to aquatic life.

Current Status

The drainage ditch remains in use to convey surface water runoff. The oil water separator at the site is routinely inspected. The Navy and EPA signed a DE decision document on May 11, 2005 for no further action at Site 19. The MDE provided a 'No Comment' letter on July 12, 2005 in lieu of signing the desktop evaluation document. Consequently, Site 19 has been closed and removed from the ER Program.

Site 20—Battery Shop Building 158

Site No.	OU	Relative Risk	Desktop Evaluation	PA/SI	RI/FS	PRAP	ROD	RD	RA	LTM	IRA	Response Complete
20		NA	2005									2005

Site Location

Site 20 is located within Building 158 in the central portion of the station.

History

The site is currently in operation, but the startup date of operations is unknown. From 1969 to 1975, battery acid was discharged to a leaching field adjacent to Building 158. No evidence is available to confirm that the battery acid was neutralized before it was discharged. Since 1975, approximately 26 gallons of sulfuric acid per year from old and damaged batteries have been neutralized in a lead-lined sink inside the building. The sink is connected to a drum located in a fully enclosed, locked wooden storage shed. The Public Works Department collects the neutralized discharge from the drum for disposal.

Actions Performed

Site 20 was included in the IAS study conducted at NAS Patuxent River in 1984. A confirmation study was not recommended for Site 20 because of the small quantity of acid that was discharged. Additionally, any acid that

may have reached groundwater would have been diluted to such an extent that the only detectable effect would have been a slight, temporary decrease in pH.

Current Status

Site 20 is still in use. A draft Desktop Evaluation concluded that no releases occurred to surface soil outside of Bldg. 158 from alleged historic disposal practices based on soil sampling for lead and other metals of potential concern that was conducted in April 2005. During site reconnaissance, floor drains were noted within the battery storage portion of the building. The results of the initial site reconnaissance and soil sampling effort were presented to the Tier I Partnering Team at a June 7, 2005, meeting. EPA and MDE expressed concerns about the general lack of available information regarding the cistern located southwest of the building. In response to these concerns, a second site visit was conducted to Site 20 on August 30, 2005. Site reconnaissance within Building 158 indicated that three floor drains within the building are currently connected to the cistern. According to a 1998 Industrial Wastewater Survey and 1999 Illicit Discharge Report obtained for the installation, the cistern reportedly discharges to the NAS Patuxent River sanitary sewer.

Information regarding the active Building 158 piping connection to the cistern was reported to the NAVFAC Washington Environmental Compliance Department and the NAS Patuxent River Environmental Department. Since the floor drain/cistern system is currently active, further investigation and/or remediation of Site 20 was not conducted using the Environmental Restoration, Navy (ER,N) funding that supports the ER Program because of the Navy's policy at that time for the source of ER and compliance program funding. Only environmental sites that were both active and ceased operation prior to 1986 are eligible for ER,N funding. Consequently, responsibility for this site was turned over to the NAVFAC Washington Environmental Compliance Department for further investigation and/or corrective action. Further action regarding investigation and/or remediation of the Building 158 floor drain/cistern system will occur under the Navy Environmental Compliance program. The Navy and EPA signed a DE decision document on December 6, 2005 for no further action at Site 20 under CERCLA. The MDE provided a 'No Comment' letter on December 8, 2005 in lieu of signing the desktop evaluation document. Site 20 has been closed and removed from the ER Program.

Site 22—Washrack and Bowser Buildings 115/201

Site No.	OU	Relative Risk	Desktop Evaluation	PA/SI	RI/FS	PRAP	ROD	RD	RA	LTM	IRA	Response Complete
22		NA	2005									2005

Site Location

Site 22 is located at Hangars 115 and 201 in the southeastern quadrant of the station. A 400-foot long drainage ditch leads from the vicinity of the wash racks at the hangars to the Chesapeake Bay seaplane basin.

History

The site was used for aircraft cleaning and maintenance. From 1943 to 1976, rinsate from the wash rack drained into an open drainage ditch that discharged to the Chesapeake Bay seaplane basin. The rinsate included Turco, grease, and oil. In 1970, a stormwater drainage system was installed at the site to eliminate the use of the open drainage ditch, and in 1976, an oil water separator was installed to collect the rinsate. The quantity of waste generated by washing operations at Site 22 was less than the quantity generated during similar operations at Building 110/111 (Site 15).

Actions Performed

Site 22 was included in the IAS conducted at NAS Patuxent River in 1984. No visible signs of contamination were observed in the drainage ditch or basin during the on-site survey. A confirmation study was recommended for Site 22 if the confirmation study for Site 15 confirmed a hazard to aquatic life.

Site 22 was included in the RFA conducted at NAS Patuxent River in 1988-89. No evidence of a release was observed at Site 22 during the RFA site visit.

Current Status

Site 22 is in use. The oil-water separator at the site is routinely inspected. The Navy and EPA signed a DE decision document on May 11, 2005 for no further action at Site 22. The MDE provided a 'No Comment' letter on July 12, 2005 in lieu of signing the desktop evaluation document. Consequently, Site 22 has been closed and removed from the ER Program.

Site No.	OU	Relative Risk	Desktop Evaluation	PA/SI	RI/FS	PRAP	ROD	RD	RA	LTM	IRA	Response Complete
25		NA	2006									2006

Site 25—Solvent Spills at Building 114

Site Location

Site 25 is located approximately 25 feet north of Building 114 in the southeastern quadrant of the station.

History

The site occupies an area approximately 200 feet by 200 feet that was used between 1943 and 1975 as a disposal area for solvents and as a cleaning area for paint brushes used in the metal plating shop. Materials reportedly released at the site contained V-M & P naphtha, turpentine, trichloroethylene, toluene, 1,1,1-trichloroethane, acetone, ethyl alcohol, benzene, zinc, chromium, lead, iron, cadmium, and silver. An estimated 13,000 pounds of thinner, turpentine, and solvents and 20,800 pounds of paint wastes were reportedly disposed at the site. The plating shop was relocated from Building 114 to Building 104 in 1975.

Actions Performed

Site 25 was included in the IAS conducted at NAS Patuxent River in 1984. A confirmation study was recommended for Site 25 because the dry well next to Building 114 (Site 24) is hydraulically connected to a small stream located southeast of Building 114. Organic constituents (e.g., benzene) and metals (e.g., lead and chromium) from solvent residues, lacquer thinner, and paint in the soil at Site 25 may have leached and migrated to the stream.

The NACIP Program confirmation study was conducted at Site 25 between 1985 and 1987. VOCs were not detected in the soil samples. The concentrations of metals detected in the soil samples were within the ranges typical of soils. The concentration of copper detected in one of the samples was one order of magnitude greater than the concentration detected in the other soil samples.

Current Status

Based on the DE prepared for this site, previous investigation results indicate there is no evidence of disposal activities having occurred at this site. Therefore, the Navy and EPA signed a DE decision document on April 4, 2006 for no further action at Site 25. The MDE provided a 'No Comment' letter on July 11, 2006 in lieu of signing the desktop evaluation document. Consequently, Site 25 has been closed and removed from the ER Program.

Site No.	OU	Relative Risk	Desktop Evaluation	PA/SI	RI/FS	PRAP	ROD	RD	RA	LTM	IRA	Response Complete
30		NA	2005									2006

Site 30–Paint and Solvent Locker Building 863

Site Location

Site 30 is located at Building 863, west of the West Patuxent Basin in the northwestern quadrant of the station. A 200-foot drainage ditch leads from Building 863 to the West Patuxent Basin.

History

According to a report, in 1970 there was visible evidence of a spill along the length of the ditch. The type(s) and quantities of the material spilled are unknown.

Actions Performed

Site 30 was included in the IAS conducted at NAS Patuxent River in 1984. No visible evidence of contamination was observed in the drainage ditch. Based on NACIP site investigations of similar facilities, the quantities of material generated were not likely to be significant and the contaminants would have been washed away, mixed with and subsequently diluted by the Patuxent River. A confirmation study was not recommended for Site 30.

Current Status

The area around Site 30 is in use, but the site no longer contains a paint and solvent locker. Based upon current site conditions, the NAS Patuxent River Tier I Partnering Team determined a PA/SI was not necessary for Site 30. The Navy and EPA signed a DE decision document on February 7, 2006 for no further action at Site 30. The MDE provided a 'No Comment' letter on February 14, 2006 in lieu of signing the desktop evaluation document. Consequently, Site 30 has been closed and removed from the ER Program.

Site 35–Agricultural Site

Site No.	OU	Relative Risk	Desktop Evaluation	PA/SI	RI/FS	PRAP	ROD	RD	RA	LTM	IRA	Response Complete
35		NA	2003									2003

Site Location

Site 35 is located north of Pine Hill Run in the southeastern quadrant of the facility.

History

The site was reportedly used as a coal storage area.

Actions Performed

Organic carbon and trace metals were detected in samples collected at the site. In 2003, aerial photography and on-site reconnaissance conclusively identified the location and extent of Site 35. It has been confirmed that the site was used to store coal.

Current Status

Site 35 is currently used for agriculture. The Navy and EPA signed a DE decision document on November 4, 2003 for no further action at Site 35. The MDE provided a 'No Comment' letter on December 15, 2003 in lieu of signing the DE document. As a result, Site 35 is closed and has been removed from the NAS ER Program.

Site 36–Waste Battery Storage Building 214

Site No.	OU	Relative Risk	Desktop Evaluation	PA/SI	RI/FS	PRAP	ROD	RD	RA	LTM	IRA	Response Complete
36		NA	2002									2002

Site Location

Site 36 is located north of the Chesapeake Bay seaplane basin on the eastern side of the station.

History

The site was used to store waste batteries removed from boats and golf carts used for mobile targets. The spent batteries were stored on the jetty behind Building 214 while awaiting final disposition. After several batteries had accumulated, the DRMO collected the batteries and handled disposal.

Actions Performed

Site 36 was included in the RFA conducted at NAS Patuxent River in 1988-89. No documented releases were recorded in the files reviewed as part of the RFA. No visible evidence of a release was observed at the site during the RFA site visit. This site was observed in January 2002 by the NAS Patuxent River Tier 1 Partnering Team to support consideration of removing the site from the ER Program using the DE process described in the FFA.

Current Status

The Navy and EPA signed a DE decision document on June 13, 2002 for no further action at Site 36. The MDE provided a 'No Comment' letter on August 5, 2002 in lieu of signing the DE document. As a result, Site 36 is closed and has been removed from the ER Program.

Site 37–Sand B	lasting Area	Building 214

Site No.	OU	Relative Risk	Desktop Evaluation	PA/SI	RI/FS	PRAP	ROD	RD	RA	LTM	IRA	Response Complete
37		NA	2002									2002

Site Location

Site 37 is located at Building 214 north of the Chesapeake Bay seaplane basin, on the eastern side of the station.

History

Building 214 was used for activities associated with maintenance of mobile targets, including repair of electronic components used for the targets. A 55-gallon steel drum of waste sand from sand blasting operations was observed immediately outside the building when the 1988-89 RFA was conducted. The RFA report stated that this drum was used to store waste sand from sand blasting operations that reportedly occurred inside the building; however, station personnel familiar with the history of operations at Building 214 indicated during the DE that sand blasting operations had not been conducted in the building.

Actions Performed

Site 37 was included in the RFA conducted at NAS Patuxent River in 1988-89. No visible evidence of a release was observed at Site 37 during the RFA site visit. This site was observed in January 2002 by the NAS Patuxent River Tier 1 Partnering Team to support consideration of removing the site from the ER Program using the DE process presented in the FFA.

Current Status

The Navy and EPA signed a DE decision document on November 12, 2002 for no further action at Site 37. The MDE provided a 'No Comment' letter on October 22, 2002 in lieu of signing the DE document. As a result, Site 37 is closed and has been removed from the ER Program.

Site 38–Scrap Storage Building 1811

Site No.	OU	Relative Risk	Desktop Evaluation	PA/SI	RI/FS	PRAP	ROD	RD	RA	LTM	IRA	Response Complete
38		NA	2002									2002

Site Location

Site 38 is located behind Building 1811, north of the Chesapeake Bay seaplane basin on the eastern side of the station.

History

Material used to construct targets for target practice by strike pilots is stored on the ground in an open storage area behind the building. The material (55-gallon drums, pieces of Styrofoam-like material and lumber) is used to adorn motorized golf carts to resemble enemy targets. The description of the site as a "Scrap Storage Area" is incorrect, since this area was never used to store scrap materials.

Actions Performed

Site 38 was included in the RFA conducted at NAS Patuxent River in 1988-89. No documented releases were recorded in the files reviewed as part of the RFA at Site 38. No visible evidence of a release was observed at the site during the RFA site visit. This site was observed in January 2002 by the NAS Patuxent River Tier 1 Partnering Team to support consideration of removing the site from the ER Program using the DE process described in the FFA.

Current Status

The Navy and EPA signed a DE decision document on August 21, 2002 for no further action at Site 38. The MDE provided a 'No Comment' letter on October 8, 2002 in lieu of signing the DE document. As a result, Site 38 is closed and has been removed from the ER Program.

Site 40–Construction Debris Landfill, Strike Area

Site No.	OU	Relative Risk	Desktop Evaluation	PA/SI	RI/FS	PRAP	ROD	RD	RA	LTM	IRA	Response Complete
40		NA	2006									2006

Site Location

Site 40 is located between the strike area building and the Chesapeake Basin seaplane basin in the southeastern quadrant of the station.

History

This area contains construction debris and miscellaneous material, including pieces of asphalt and concrete, bricks, spools of wire, scrap metal, ordnance containers, and drums.

Actions Performed

Site 40 was included in the RFA conducted at NAS Patuxent River in 1988-89. No documented releases were recorded in the files reviewed as part of the RFA for Site 40. No visible evidence of a release was observed at the site during the RFA site visit, but three barrels of waste oil were present at the time of the site visit.

Current Status

Site 40 is not in use. The DE determined there is no evidence that disposal of hazardous materials occurred at the site. Therefore, the Navy and EPA signed a DE decision document on February 7, 2006 for no further action at Site

40. The MDE provided a 'No Comment' letter on February 14, 2006 in lieu of signing the desktop evaluation document. Consequently, Site 40 has been closed and removed from the ER Program.

Site 42–Coal Disc	osal Area Building 604

Site No.	OU	Relative Risk	Desktop Evaluation	PA/SI	RI/FS	PRAP	ROD	RD	RA	LTM	IRA	Response Complete
42		NA										2001

Site Location

Site 42 is located adjacent to Building 604 in the northwestern quadrant of the station, and based on review of historic aerial photographs, is co-located with Site 23.

History

This area was used as a storage area for coal used in a former boiler at Building 604. The site is approximately 500 square feet in area, and is located upslope of the Patuxent River. Drainage across the site appears to flow through a ditch which likely discharges to the river.

Actions Performed

Site 42 was included in the RFA conducted at NAS Patuxent River in 1988-89. Crushed coal, slag, and fly ash material covered the site at the time of the RFA site visit.

Current Status

Site 42 is in use. As Site 42 is co-located with Site 23, the issues requiring investigation will be addressed by the Site 23 investigation; consequently, Site 42 is considered to be a duplicate site and has been removed from the ER Program.

Site 45–Disposal Area

Site No.	OU	Relative Risk	Desktop Evaluation	PA/SI	RI/FS	PRAP	ROD	RD	RA	LTM	IRA	Response Complete
45		NA	2003									2004

Site Location

Site 45 is located at the intersection of Taxiways A and B in the center of the station.

History

The area was used for asphalt and concrete production prior to construction of engine test facilities.

Actions Performed

A preliminary site investigation was conducted at Site 45 in 1995. Exploratory trenches were excavated to check for buried debris, and three soil samples were collected. Additional soil samples were collected from 0 to 1 foot and at 10 feet below grade at six locations. Several VOCs and SVOCs were detected at low concentrations in soil samples. In 2003, the NAS Patuxent River Tier I Partnering Team reviewed the history of Site 45, and made a determination as to the aerial extent of the site to be considered in the DE.

Current Status

Site 45 contains an engine test facility that is in use. The Navy and EPA signed a DE decision document on March 17, 2004 for no further action at Site 45. The MDE provided a 'No Comment' letter on October 4, 2004 in lieu of signing the DE document. As a result, Site 45 has been removed from the ER Program.

Site 52–Communication Towers

Site No.	OU	Relative Risk	Desktop Evaluation	PA/SI	RI/FS	PRAP	ROD	RD	RA	LTM	IRA	Response Complete
52		NA	2005									2005

Site Location

Site 52 includes all communication towers on the station that satisfy two criteria.

- Towers that are no longer in use, or towers that have been previously removed; and
- Towers that were painted with lead-based paint (generally those constructed prior to 1978).

History

The communication towers may have been painted with lead-based paint, in which case soil underlying the communication towers may contain chips of lead-based paint as a result of historic maintenance activities.

Actions Performed

An inventory of Communication Towers was prepared.

Current Status

Site 52 is in use. The Navy and EPA signed a DE decision document on April 6, 2005, for no further action at Site 52. The MDE provided a "No Comment" letter on July 12, 2005 in lieu of signing the desktop evaluation document. Consequently, Site 52 was closed and removed from the ER Program.

Site No.	OU	Relative Risk	Desktop Evaluation	PA/SI	RI/FS	PRAP	ROD	RD	RA	LTM	IRA	Response Complete
53		NA	2002									2002

Site 53–Waste Flammable Storage Building 1811

Site Location

Site 53 was a wooden shed known as Building 1811, located behind Boathouse No. 2, north of the Chesapeake Bay seaplane basin.

History

Raw material flammables were stored inside the shed. Waste flammables (i.e., JP-5 and gasoline) used as cleaning solvents were placed in 5-gallon cans that were stored in 55-gallon drums used as overpack drums. The drums were stored on pallets outside the shed in an area covered by a hinged roof attached to the side of the shed pending removal for off-site disposal.

Actions Performed

Site 53 was included in the RFA conducted at NAS Patuxent River in 1988-89. No documented releases were recorded in the files reviewed as part of the RFA for Site 53. No visible evidence of a release was observed at the site during the RFA site visit. This site was observed in January 2002 by the NAS Patuxent River Tier 1 Partnering Team to support consideration of removing the site from the ER Program using the DE process described in the FFA.

Current Status

Site 53 is not in use. The Navy and EPA signed a DE decision document in June 2002 for no further action at Site 53. The MDE provided a 'No Comment' letter in August 2002 in lieu of signing the DE document. As a result, Site 53 has been removed from the ER Program.

Site 54–Aircraft Hot Refueling Building 1644

Site No.	OU	Relative Risk	Desktop Evaluation	PA/SI	RI/FS	PRAP	ROD	RD	RA	LTM	IRA	Response Complete
54		NA	2008									2008

Site Location

Site 54 was an Aircraft Hot Refueling Facility Area near the Pantograph fuel dispensing system and Building 1644.

History

This site was first identified in the RFA (A.T. Kearney, 1989) as the Aircraft Hot Refueling Facility Area. The site was not given a SWMU designation or never formally part of the CERCLA program. The site was noted as one of the areas where underground and aboveground storage tanks (USTs/ASTs) were present at the NAS Patuxent River. The RFA (A.T. Kearney, 1989) identified four steel ASTs to have been located at the site. Two ASTs had a capacity of 12,000 gallons and two had a capacity of 24,000 gallons. The tanks stored JP-5 and installed in 1978.

Actions Performed

The FFA did not list or included Site 54 as a site that required action under the CERCLA program or the Maryland UST program. Additionally, no records were found indicating any spills or releases at Site 54.

Current Status

The Navy documented response complete/site closeout for Site 54 in a Memorandum to File dated March 28, 2008.

Site Inspections

Summaries of ER Program Sites 14, 43, 44, 47, 48, 49, and 50 which were closed and removed from the ER Program based on SI findings are presented below.

Site No.	OU	Relative Risk	Desktop Evaluation	PA/SI	RI/FS	PRAP	ROD	RD	RA	LTM	IRA	Response Complete
14		NA		2003- 2006								2006

Site 14—Old Fire Fighting Burn Pad

Site Location

Site 14 is located in the middle of the airfield immediately adjacent to Echo South Taxiway in the east-central portion of the facility.

History

Based on historic aerial photographs, the site was used from the late 1950s to the late 1970s or early 1980s by the NAS Patuxent River Fire Department to practice extinguishing aircraft fires. Typically, fires at this site were started on a concrete pad using gasoline, diesel oil, or waste oil. Free-phase petroleum product was detected at Site 14. NAS Patuxent River has addressed the petroleum contamination at the site under the MDE Oil Pollution Control Program.

Actions Performed

Site 14 was included in the IAS conducted in 1984. A confirmation study was not recommended for Site 14 because no evidence of environmental damage or stressed vegetation was visible in the vicinity of the site.

Current Status

Fieldwork for a Preliminary Assessment/Site Inspection (PA/SI) was completed in 2004, and a PA/SI report recommending no further action was completed in early 2006. Consequently, Site 14 has been closed and removed from the ER Program.

Site No.	OU	Relative Risk	Desktop Evaluation	PA/SI	RI/FS	PRAP	ROD	RD	RA	LTM	IRA	Response Complete
43		Medium		2008								2008

Site Location

Site 43 is located south of Site 12 (Rifle Range Landfill) and north-northwest of Site 41 in the northern portion of the station.

History

The site reportedly served as a drying bed for material dredged from the East Patuxent and West Patuxent basins. The NAS had a permit to use the site for dredged material.

Actions Performed

A DE was performed in 2005 to provide information on historical operation at Site 43 and to serve as an initial assessment of this site to determine if there is a need for further evaluation.

Current Status

Site 43 is sometimes used for military training, but was used for placement of additional sediment dredged from the West Patuxent Basin in 2008, and more recently from East Patuxent Basin. Due to comments provided by the EPA and MDE on the initial DE report, additional investigation of the site was conducted. In August 2007, a work plan to further characterize the site was prepared, and surface and subsurface soil sampling was completed in October 2007. The site inspection report was completed in September 2008. Based on the findings presented in the SI report, no further action is necessary at Site 43, and the site was removed from the ER Program.

Site 44–Fill Area

Site No.	OU Relative Risk	Desktop Evaluation	PA/SI	RI/FS	PRAP	ROD	RD	RA	LTM	IRA	Response Complete
44	Medium		2011								2011

Site Location

Site 44 is located south-southwest of Site 3, the disposal site near Goose Creek and along the shoreline of Chesapeake Bay in the east-central portion of the station.

History

The area may have been used as a fill area from 1957 until 1965.

Actions Performed

A SI was conducted in April 2010. Based on the results of the human health and ecological screening level risk evaluations for the SI, no further investigation or action was warranted for Site 44.

Current Status

The SI report for Site 44 was completed in March 2011 and has been removed from the ER Program.

Site 47–Dry Well Building 1354

Site No.	OU	Relative Risk	Desktop Evaluation	PA/SI	RI/FS	PRAP	ROD	RD	RA	LTM	IRA	Response Complete
47		NA		2004- 2006								2006

Site Location

Site 47 is located adjacent to Cedar Point Road in the central portion of the station.

History

Photographic chemicals from the Photo Shop were discharged to the sanitary sewer. A dry well exists on the west side of the building that may have received wastewater from the lab in the past. The dry well contains one influent pipe and a pervious gravel base that allows direct discharge to the subsurface. Dye released in floor drains within the mechanical room of the photo lab was detected in the dry well. Condensate from the air conditioning/heater system is also discharged to the dry well.

Actions Performed

A Site Screening Investigation was completed at Site 47 in 1999. Tetrachloroethene and three metals detected in groundwater exceeded the human health screening levels. Drywell sediments contained one PCB, one pesticide, and six metals that exceeded conservative human health screening levels. The SSI concluded the material in the drywell does not appear to have adversely affected groundwater quality.

Current Status

To address concerns identified by the 1999 screening investigation, an Expanded Site Inspection work plan was prepared and implemented in 2004. The Expanded Site Inspection report completed in early 2006 recommended that no further action was required. Therefore, Site 47 has been closed and removed from the ER Program.

Site 48–Water Tower Building 519, Site 49–Water Tower Building 520, Site 50–Water Tower Building 521

Site No.	OU	Relative Risk	Desktop Evaluation	PA/SI	RI/FS	PRAP	ROD	RD	RA	LTM	IRA	Response Complete
48		NA		2002- 2003							2004	2005
49		NA		2002- 2003							2004	2005
50		NA		2002- 2003							2004	2005

Site Location

Site 48 is located at Building 519, and Site 49 is located at Building 520, both of which are in the west-central portion of the station. Site 50 is located at Building 521 in the southeastern quadrant of the station.

History

The original water towers at Sites 48, 49, and 50 were constructed prior to 1978; therefore, it is suspected that lead-based paint was used on the towers. The original towers at these three locations were demolished in 2001 and replaced with new water towers currently located adjacent to the locations of the original water towers. There was a concern that soil under or in the vicinity of the original water towers may contain lead-based paint chips as a result of maintenance activities on the former towers.

Actions Performed

A PA/SI work plan and associated field sampling event was completed in FY 2003. Sampling results indicate levels of lead exceeding the EPA human health benchmark of 400 mg/kg.

Current Status

Sites 48, 49, and 50 are in use, and each contains a new water tower adjacent to the former water tower location on each site. After a review of the results from the PA/SI sampling, the NAS Patuxent River Tier I Partnering Team agreed that a formal PA/SI report was not required. The sampling findings were incorporated into an EE/CA report prepared in support of a removal action for each of these sites to address lead-contaminated soil as a result of paint chips in the soil. An IRA was conducted for these sites in the fall of 2004. A closeout report was prepared in 2005 documenting that no further action is required for Sites 48, 49 and 50 as a result of the removal action (CH2M HILL, 2005). Consequently, Sites 48, 49 and 50 were removed from the ER Program.

No Action, No Further Action, and Action Record of Decisions

The sites closed and removed from the ER Program based on a No Action ROD, No Further Action ROD, or Action ROD where the removal action or protective remedy was completed and cleanup levels were achieved (Sites 2, 3, 4 OU-1, OU-2, OU-3, OU-4, OU-6, 6 OU-2, 6A, 24, 27, 28, 29, 41, 46, 1 OU-2, 12 OU-2, and 11 OU-2) are summarized below.

Site 2—Disposal Site Near Pond 1

Site No.	OU	Relative Risk	Desktop Evaluation	PA/SI	RI/FS	PRAP	ROD	RD	RA	LTM	IRA	Response Complete
2		Medium			2011- 2015	2015	2015					2015

Site Location

Site 2 occupies approximately 15 acres and is located on the southern and northeastern shores of Pond 1 in the northwestern quadrant of the station. The area around Pond 1 is wooded and rises steeply from the surface of the pond. Pond 1 occupies the former site of a wetland that was located at the bottom of a ravine.

History

The site was used in 1942 and 1943 during the construction of the station for the disposal of construction debris, miscellaneous station wastes, and 55-gallon drums containing various types of oils. An unknown quantity of waste was disposed at the site. In 1950, Pond 1 was created when the wetland was cleaned out using draglines and subsequently dammed. During the construction of Pond 1, partially buried 55-gallon drums were found in the vicinity of what is now the southern shore of the pond. Leachate from partially buried drums was observed during the excavation of the pond.

Actions Performed

Site 2 was included in the IAS study conducted at NAS Patuxent River in 1984. A confirmation study was recommended for Site 2 because of the potential for residual organic contamination present in the soil and groundwater to migrate into Pond 1 and accumulate in the bottom sediments and/or fish tissue. Pond 1 is stocked for recreational fishing, so a potential exists for organic contaminants to enter the food chain.

A NACIP Program confirmation study was conducted at Site 2 between 1985 and 1987. No VOCs or elevated concentrations of inorganic constituents were detected in surface water samples collected at Site 2. Elevated concentrations of metals and low levels of organic compounds were detected in sediment samples, and low concentrations of SVOCs and pesticides were detected in sediment and fish samples. The pesticides detected at Site 2 may be the result of historical widespread use of pesticides at NAS Patuxent River to control insects.

An IRI was conducted at Site 2 in 1991. Low concentrations of metals, one polychlorinated biphenyl (PCB) compound and several pesticides were detected in sediment samples. Low concentrations of metals and one pesticide were detected in fish samples.

In April 2011, a magnetometer survey was conducted at Site 2 as part of the RI scoping and the magnetic anomalies were investigated in August 2011. The anomalies that could not be attributed to known sources (e.g., metallic debris) will be further investigated or removed to extent practical as part of the RI. RI fieldwork was completed in October 2012.

Current Status

Site 2 is not in use. The RI report for Site 2 was completed in January 2015. An ecological investigation of the watershed that contains Site 2 has been completed. The Agency for Toxic Substances and Disease Registry (ATSDR) conducted a public health assessment at NAS Patuxent River in 1995 and 1996 (ATSDR, 1997). ATSDR concluded that until additional data were available for a risk assessment, fish consumption from Pond 1 should be limited to 19 meals per year for 7 years. The Final PRAP was completed in June 2015 and a public meeting for the PRAP was held on June 16, 2015. A 'No Action' ROD for Site 2 soil, sediment, surface water, and groundwater was signed on September 15, 2015, and as a result, the site has been closed and removed from the ER program.

Site No.	OU	Relative Risk	Desktop Evaluation	PA/SI	RI/FS	PRAP	ROD	RD	RA	LTM	IRA	Response Complete
3		High		2005- 2006	2010- 2015	2015	2015				2012- 2014	2015

Site 3—Disposal Site Near Goose Creek

Site Location

Site 3 occupies approximately 21.9 acres and is located west of the southern edge of Goose Creek in the northeastern quadrant of the facility.

Site History

The site was used for approximately six months during 1959 and 1960 as the main solid waste disposal site for the station. Waste reportedly disposed at the site included cardboard, plastic, paper, landscaping debris, hospital wastes, cesspool and sewage sludge, demolition and construction debris, POL products, paints, antifreeze, solvents, pesticides, asbestos, and photographic laboratory wastes. It is also reported that the liquid wastes were occasionally burned (flashed) at the site.

Actions Performed

Site 3 was included in the IAS conducted for NAS Patuxent River in 1984. A confirmation study was not recommended for Site 3 because relatively minor quantities of waste had been disposed and the liquids had been flashed.

A site screening investigation for this site was completed in 1999. The investigation indicated the fill area appears to be contained and stable. Only trace quantities of VOCs and pesticides were detected in in-situ groundwater samples, and elevated levels of pesticides were detected in sediment samples.

An Expanded Site Inspection (ESI) was initiated in FY 2006 to provide additional data necessary to definitively determine the need for a remedial investigation. As a result of Navy, EPA and MDE review of the draft ESI report, a decision was made to proceed directly to generation of a remedial investigation report. The draft RI report was submitted to EPA and MDE in July 2009. As a result of EPA and MDE comments, the Navy decided to collect additional data to fill some data gaps, and to prepare an EE/CA report to support a Non-time-Critical Removal Action (NTCRA) prior to completing the RI. The supplemental RI investigation to fill the data gaps was completed in April 2012 and the EE/CA was completed in June 2012. An action memorandum was signed by the Navy in August 2012 and the NTCRA was performed between 2012 and 2014.

Current Status

Site 3 is not in use. The NTCRA was completed in June 2014, and followed by a Final RI in September 2015. The Final PRAP and public meeting for Site 3 was held in August 2015. A ROD designating 'No Further Action' for site soil and 'No Action' for site sediment, surface water and groundwater was signed on September 29, 2015, resulting in site closure and removal from the ER Program.

Site No.	OU	Relative Risk	Desktop Evaluation	PA/SI	RI/FS	PRAP	ROD	RD	RA	LTM	IRA	Response Complete
4	0U-1	High			2002- 2014	2014	2015			2003- 2006, 2011- 2013		2015
4	OU-2	High			2002- 2008	2009	2009					2009
4	OU-3	High			2002- 2008	2009	2009					2009
4	OU-4	High			2002- 2008	2009	2009					2009
4/5	OU-6	High			2008	2008	2008					2008

Site 4 OU-1, 2, 3, 4 and 6 — Hermanville Disposal Site

Site Location

Site 4 occupies approximately 76.4 acres, and is located east of Shaw Road and south of Pine Hill Run near the southern boundary of the station. A portion of Site 4 is also located west of Shaw Road. Pond 3 (Holton Pond, which is currently dry as a result of the need to breach the dam due to structural instability of the dam) is located northwest of the portion of Site 4 located west of Shaw Road. The St. Mary's County Metropolitan Commission (METCOM) Wastewater Sewage Treatment Plant is located east of the site. In general, the ground surface slopes gently to the north. North and northwest of the site, the elevation of the ground surface abruptly decreases to Pine Hill Run and Pond 3 (Holton Pond), respectively.

History

Between 1943 and 1960, an approximately 8 acre area in the central portion of the site was used for the disposal of an estimated 63,900 tons of solid and liquid waste generated by the station. Approximately 63,750 tons of cardboard, paper, and plastic were disposed at Site 4, along with 150 tons of waste oil, paint cans, antifreeze products, solvents, paint thinners, photographic laboratory wastes, asbestos, pesticides, hospital wastes, cesspool and sewage sludge, demolition and construction debris, and landscaping wastes. Disposal operations consisted of placing waste material in trenches that were approximately 10 feet wide, 10 feet deep, and 300 feet long. The waste material was regularly burned and covered with soil. The area west of Shaw Road reportedly was used for random dumping of soil and construction debris after Shaw Road was rerouted.

Actions Performed

Site 4 was included in the IAS conducted for NAS Patuxent River in 1984. The study recommended that a confirmation study be performed for Site 4 because a potential exists for metals and organic constituents to migrate from the disposal trenches via groundwater to Pond 3, Pine Hill Run, and adjacent wetlands. Also, the potential was identified for constituents to accumulate in the aquatic organisms and enter the food chain.

The NACIP Program confirmation study was conducted at Site 4 between 1985 and 1987. Metals and low concentrations of VOCs were detected in groundwater samples. An IRI was conducted at Site 4 in 1991. Low concentrations of VOCs were detected in groundwater samples. RI field work was conducted at Site 4 in 1996 and 1997. A surface geophysical survey was conducted to confirm landfill boundaries estimated from aerial photographs, and to identify potential buried debris west of Shaw Road. Test pits were excavated to confirm the geophysical survey results. Additional remedial investigation activities were conducted in 2003 and 2004. RI report preparation began in FY 2007 and completed in 2014. An interim remedial action was conducted in 2003-2004 to remove surface debris and wastes from the trench landfill areas, and another interim action is planned for a portion of Site 4 located west of Shaw Road.

During the 2003-2004 interim remedial action, four locations were identified with lead concentrations exceeding regulatory criteria for hazardous waste. A phosphate amendment was mixed with the soil from these areas and

the soil sampled and analyzed for lead concentrations using the Toxicity Characteristic Leaching Procedure. Once analytical results indicated the soil was not hazardous, the material was hauled to the Charles County Sanitary Landfill, Maryland. Approximately 80,170 tons of waste material were removed or excavated from both Sites 4 and 5 and disposed off-site as nonhazardous waste.

Operable Units

Site 4 was divided into multiple operable units to facilitate addressing the data quality objectives developed for the remedial investigation of different areas of Site 4 and to expedite removal of portions of the site from the ER Program in the event that parcels of these sites were designated to support the base mission. In addition, sitewide groundwater for Sites 4 and 5 was designated as a separate OU. The OU designations for areas of Site 4 are as follows:

- OU-1 (designated as Area 4A in previous documents) is west of Shaw Road;
- OU-2 (Area 4B in previous documents) is the southern portion of Site 4;
- OU-3 (Area 4C in previous documents) is the central portion of Site 4 encompassing the former excavation areas;
- OU-4 (Area 4D in previous documents) is the northern portion of Site 4;
- OU-5 is Site 5 in its entirety; and
- OU-6 is site-wide groundwater combined for both Sites 4 and 5.

The OUs designated for Sites 4 and 5 correspond to separate physical areas where activities were conducted at various times during the site history that may have contributed the release of different potential contaminants to the site.

Current Status

The remedial investigations for OU-2, OU-3 and OU-4 were completed in November 2008 and March 2009. A ROD was signed in September 2009 that identified 'No Action' for OU-2 (Area 4B) and 'No Further Action' for OU-3 (Area 4C) and OU-4 (Area 4D). Additionally, a 'No Action' ROD for OU-6 (Groundwater at Sites 4/5) was signed in October 2008.

The Remedial investigation for OU-1, ongoing since 2002, was completed in September 2014. Following the results of the RI, a PRAP was issued in December 2014, identifying 'No Further Action' for OU-1 soil and 'No Action' for OU-1 sediment and surface water. No comments or new information were received during the public comment period that would affect this decision, thus, a ROD identifying 'No Further Action' for OU-1 soil and 'No Action' for OU-1 sediment and surface water was signed on September 15, 2015.

Site No.	OU	Relative Risk	Desktop Evaluation	PA/SI	RI/FS	PRAP	ROD	RD	RA	LTM	IRA	Response Complete
5	OU-5	High			2002- 2012	2012	2013				2003- 2006, 2011	2013

Site 5 OU-5 —	Disposa	Site Near	Pine	Hill Run
---------------	---------	-----------	------	----------

Site Location

Site 5 occupies approximately 11.4 acres and is located along the south bank of a portion of Pine Hill Run in the southeastern area of the facility. The topography of the site drops steeply to Pine Hill Run to the north and east.

History

The site was used for disposal by placement of waste and construction debris on the ground surface along an embankment bordering Pine Hill Run. The period of time the site was in use and the types and quantities of waste

disposed at Site 5 are unknown. However, rusty vehicle parts, coils, springs, and miscellaneous scrap metal were partially exposed at the site prior to removal of surface debris during the interim remedial action conducted in 2003-2004, and concrete construction debris is also visible in some areas of the site.

Actions Performed

Site 5 was included in the 1984 IAS conducted for NAS Patuxent River. A confirmation study was not recommended for Site 5 because of the largely inert nature of the material disposed at the site. However, the site was designated in the FFA as one of the sites requiring completion of an RI/FS. The initial RI field work was conducted at Site 5 in 1996 and 1997. RI activities continued in 2003-2004, and were completed in 2006. An interim remedial action was conducted in 2003-2004 to remove surface debris from Site 5. Approximately 75,206 tons of waste were removed from Site 4, and approximately 4,964 tons were removed from Site 5 and disposed off-site as nonhazardous waste.

The RI and interim removal action for Site 5 were conducted concurrently with the RI and interim removal action for Site 4. As a result of grouping investigation and remedial activities together for Sites 4 and 5, Site 5 was also designated as a separate operable unit in its entirety, specifically OU-5. In addition, groundwater beneath both Sites 4 and 5 was combined and designated as a separate operable unit, specifically OU-6.

The boundaries of the Sites 4 and 5 push-out disposal areas were initially delineated during a geophysical screening survey conducted in April 2005 for munitions and explosives of concern. Subsequently, test pits were excavated at selected locations to confirm the horizontal and vertical extent of the push-out disposal areas. In addition, samples were collected to determine whether contaminants may have migrated beyond the limits of the disposal areas into surrounding undisturbed/native soil.

For OU-5 (Site 5), as part of the RI, four trenches were excavated in the push-out area to assess the types and volume of wastes present in this location. Waste characterization samples, native soil samples, and groundwater samples were collected from each trench. In addition, undisturbed/native soil samples from different depths were collected immediately outside of the footprint of the push-out area near the end of each trench.

Current Status

Site 5 is not in use. The western portion of Site 5 was the location selected for the construction of a 1.8 acre nontidal freshwater wetland constructed in 2004 as part of the OU-1 ROD for Sites 1/12 to compensate for wetlands filled during construction of the soil cover for the Fishing Point Landfill remedy. Ecological risks associated with Site 4 were addressed as part of the Pine Hill Run Watershed Baseline Ecological Risk Assessment. Soil, sediment, and surface water for Site 5 were addressed as OU-5 concurrently with Site 4, and the RI for OU-5 is presented in Volume 7 of the ten volume RI report for both Sites 4 and 5. Groundwater for Site 5 was included in OU-6, and the RI is presented in Volume 8 of the ten volume RI report for Sites 4 and 5. The Final RI for OU-6 was completed in June 2008 and a 'No Action' ROD was signed in September 2008.

The RI for OU-5 identified waste material disposed in an unpermitted disposal area at Site 5. The waste needs to be removed to support the final remedy for Site 5 and to achieve the goal of unrestricted future use. An interim removal action was scheduled to remove the waste at Site 5. The IRA helps to support the possible reuse of a portion of Site 5 for the potential future expansion of the METCOM wastewater treatment plant.

In June 2009, an After Action Report was completed and approved by NOSSA and DDESB to remove the explosive safety requirements imposed as a result of the ESS completed in September 2005 for the remedial investigation activities at Sites 4/5. An EE/CA report was completed in March 2009 for the IRA, and an Action Memorandum was executed by the Navy in 2010 for the removal action at Site 5. The removal action for Site 5 began in April 2011, but was stopped when MEC were found. An ESS was completed and approved by NOSSA and DDESB in December 2011. The IRA resumed in December 2011 and site restoration was completed in April 2013. A "No Further Action" for soil and "No Action" for sediment and surface water ROD was issued for Site 5 OU-5 on April 8, 2013. The Construction Closeout Report was finalized in June 2014.

Site No.	OU	Relative Risk	Desktop Evaluation	PA/SI	RI/FS	PRAP	ROD	RD	RA	LTM	IRA	Remedy In Place	Response Complete
6	OU-2	Medium			2003- 2008	2008	2008				2008		2008
6A		NA			1996	2004	2004						2004

Site 6 and 6A OU-2 – Bohneyard

Site Location

Site 6 is located south of Bohne Road in the northwestern quadrant of the station, adjacent to the Fuel Farm and east of the intersection of Bohne Road and the nearby taxiway. For purposes of the ER Program, Site 6 consists of two discrete areas referred to as Site 6 and 6A. Site 6 comprises the western portion of the ER site where a fuel truck parking area was constructed as part of the final remedy. Site 6A refers to the area east of the fuel truck parking area that is currently used for storage of equipment and materials. Surface drainage at Site 6 is primarily westward toward an unnamed drainage channel. This drainage channel discharges into the Supply Pond north of the Fuel Farm, and eventually flows into the West Patuxent River seaplane basin.

Operable Units

To efficiently manage remedial action priorities at Site 6 and meet station needs for land use, Site 6 was divided into two operable units. OU-1 consists of soil in the area where drums and tanks historically were stored, and in the storage area to the east referred to as Site 6A. OU-2 consists of downgradient surface water and sediment as well as groundwater beneath and downgradient of both Site 6 and 6A.

History

The site occupies a total of approximately 14 acres and was used for multiple purposes in the past. Between 1943 and 1949, the area was used for the disposal of approximately 6,000 tons (107,000 cubic feet) of fly-ash and bottom-ash material generated by the station's coal-fired power plant. This material reportedly covered the area in a 6-inch thick layer of ash. Between 1949 and approximately 1955, the area was used as the Defense Property Disposal Office (DPDO) storage yard. Beginning about 1955, an estimated 8 tons of liquid wastes were stored in drums and a partially buried 10,000-gallon tank at the site. Many of the drums stored at the site reportedly leaked. The drums and tank were removed, and in October 1989, approximately 6 inches of sludge was placed over the site. Liquid wastes stored at Site 6 included POL wastes, solvents, paint thinners, paints, and oil-water separator sludge. Scrap metal and faulty or unused vehicles and equipment were also stored at the site.

Actions Performed

Actions performed at OU-1 are summarized in Section 3.1.2. The actions performed at OU-2 are summarized below.

- Initial fieldwork for the OU-2 RI was completed during 1996 and 1997, and additional fieldwork was completed in 2004 and 2005. The Final RI for OU-2 was completed in July 2008.
- Completion of the OU-2 RI was complicated by the discovery of PCB contamination in an area previously presumed to be uncontaminated.
- The ecological risks associated with Site 6 were addressed as part of the Gardiner's Pond/Supply Pond Watershed Baseline Ecological Risk Assessment.
- With the support of the EPA and MDE, the Navy completed an EE/CA with a subsequent NTCRA to address PCB contamination in surface soil/sediment for OU-2. The removal action was completed in June 2008 and addressed all areas of OU-2 that posed potential ecological risks to downgradient receptors.
- During the IRA, subsurface PCB contamination was discovered in a limited area outside of but immediately adjacent to the boundary of Site 6. The Navy, in consultation with EPA and MDE, decided that this area with subsurface PCB contamination will be addressed as new ER Site 56.

Current Status

Following completion of the IRA in June 2008, a 'No Further Action' ROD was signed in September 2008 for OU-2.

Site No.	OU	Relative Risk	Desktop Evaluation	PA/SI	RI/FS	PRAP	ROD	RD	RA	LTM	IRA	Response Complete
24		NA			2006	2007	2007					2007

Site 24—Dry Well Building 114

Site Location

Site 24 is the former dry well located southwest of Building 114, just west of Sears Road in the southeastern quadrant of the station. Surface runoff from the site flows to a stream located southeast of the site that discharges into the Chesapeake Bay seaplane basin. The dry well, associated piping, and surrounding soils were removed in 1996.

History

Rinse waters from plating operations at Building 114 were discharged to the dry well from 1943 to 1970. Metals common in the rinse waters included chromium, cadmium, copper, and silver. Limestone chips were placed in the bottom of the dry well to treat the acidic rinse water discharged into the dry well.

Actions Performed

Site 24 was included in the IAS conducted at NAS Patuxent River in 1984. A dye test conducted during the IAS demonstrated a hydraulic connection between the dry well and the stream, which is located southeast of Building 114.

The NACIP Program confirmation study was conducted at Site 24 between 1985 and 1987. Elevated concentrations of metals were detected in one of the groundwater samples and a water sample from the dry well. Slightly elevated concentrations of metals were detected in soil, surface water, and sediment samples and the dry well sediment sample.

An IRI was conducted at Site 24 in 1991. Metals and cyanide were detected in groundwater samples at concentrations exceeding those detected in the background well. VOCs were detected in sediment samples.

An EE/CA for a NTCRA was prepared in 1994 for the Site 24 dry well. The remedial alternative recommended in the EE/CA for Site 24 was the excavation and off-site disposal of the contaminated soil from the source area in a landfill. A removal action was conducted in 1996, and the dry well, associated piping, and surrounding contaminated soil were removed and disposed off-site. Soil from the drainage ditch also was removed. The final section of piping at Site 24 was removed in 2000 following a delay due to ongoing construction at a nearby site.

Current Status

The dry well at Site 24 was removed in 1998, and the building adjacent to the former dry well location is currently used for office space. Initial fieldwork for the RI was conducted in 1996 and 1997. Additional field investigation was performed in late 2005 to complete the RI. The Final RI report was completed in August 2007. Based on the RI results, no further action was necessary to protect human health and the environment. A 'No Further Action' ROD for the site was signed by the Navy in September 2007, and as a result the site has been closed and removed from the ER Program.

Site No.	OU	Relative Risk	Desktop Evaluation	PA/SI	RI/FS	PRAP	ROD	RD	RA	LTM	IRA	Response Complete
27		NA			2001- 2003	2003	2003					2003

Site Location

Site 27 is located south-southwest of the Hermanville Disposal Site (Site 4) and east of the Patrol Road near the southern boundary of the station. The site has been developed since being removed from the ER Program.

History

Site 27 was first evaluated during an IAS of the NAS conducted in 1984 (Hart and Associates, 1984). This study concluded there was no need for further investigation of Site 27 based on a lack of evidence of waste disposal at the site. During a 1994 study of historical aerial photographs conducted by EPA, Site 27 was grouped together with Sites 4 and 5, both of which are known waste disposal areas, because of the proximity of Site 27 to these known disposal sites and because the boundaries of the individual sites had not been clearly defined. Several ground scars (i.e., disturbed areas) were visible on Site 27 in a 1943 aerial photograph. These ground scars and the proximity of Site 27 to the disposal areas at Sites 4 and 5 apparently served as the basis for inclusion of Site 27 in the ER Program.

Actions Performed

Site 27 was included in the IAS conducted at NAS Patuxent River in 1984. The study recommended that a confirmation study not be conducted for Site 27 because the on-site survey found no evidence of waste at the site.

The initial RI activities for Site 27 were conducted in 1996-97 when RI field activities were performed concurrently to investigate Sites 4, 5, and 27. A surface geophysical survey was conducted to determine whether buried debris was present in the disturbed areas shown in historical aerial photographs, and one monitoring well was installed on Site 27. No geophysical anomalies were identified.

Due to a request by the station in 2001 to use Site 27 for a Military Construction project to build a training/readiness center for the Maryland Army National Guard, Site 27 was addressed separately from Sites 4 and 5 to close the site on an expedited schedule. Additional RI activities to complete the investigation of Site 27 were conducted in late 2001 and 2002.

Current Status

The RI was completed in 2003, and unacceptable risks to human health or the environment were not identified for Site 27. EPA signed a 'No Action' ROD on September 26, 2003. MDE issued a letter of concurrence for the ROD on September 25, 2003. Site 27 has been removed from the NAS ER Program.

Site No.	OU	Relative Risk	Desktop Evaluation	PA/SI	RI/FS	PRAP	ROD	RD	RA	LTM	IRA	Response Complete
28		Medium			2010- 2012	2013	2014	2014	2014- 2016			2016

Site 28—Transformer Storage Area

Site Location

Site 28 is located south of Peary Road in the central portion of the station. The site is currently grass-covered and essentially flat.

History

Site 28 was used from the 1940s until 1973 for the storage of vintage 1940s and 1950s transformers. It has been reported that as many as 100 transformers were stored on concrete pads at the site.

Actions Performed

Site 28 was included in the 1984 IAS conducted at NAS Patuxent River. The study recommended that a confirmation study be performed for Site 28 because of the potential for PCB-contaminated oil to have leaked from transformers into soil adjacent to the storage pad.

The NACIP Program confirmation study was conducted at Site 28 between 1985 and 1987. Pesticides were detected in soil samples. PCBs were detected in all surface soil samples and two of the subsurface soil samples. Based on the sampling results, it was confirmed that a hazard to human health and the environment was present at Site 28.

Site 28 was included in the RFA conducted at NAS Patuxent River in 1988-89. Stains were observed on the concrete pads during the RFA site visit.

An EE/CA report was prepared in 1989/1990 for a removal action at Site 28. The EE/CA report summarized the results of pre-response activities and developed, evaluated, and recommended potential response action alternatives. The remedial alternative recommended by the EE/CA for Site 28 was the excavation and disposal of contaminated soil in an off-site RCRA-compliant landfill. A PCB soil clean-up action level of 50 ppm was set by MDE for Site 28.

An IRI was conducted at Site 28 in 1991. A fuel odor was detected in the soil during borehole drilling, and PCBs were detected in one groundwater sample.

A soil removal action was performed at Site 28 in February and March 1991. A total of 2,300 tons of contaminated soil were excavated from the site and transported to a landfill cell in Model City, New York, which met the requirements of the Toxic Substances Control Act. Samples collected after the removal of the contaminated soil confirmed that a PCB soil cleanup action level of 10 ppm was achieved for Site 28. The excavation was backfilled with well-graded and contaminant-free fill, compacted, and covered with a layer of topsoil.

Current Status

Site 28 is not in use. Additional sampling was conducted along a drainage area downgradient of Site 28 in March 2007 to support the East Patuxent River Watershed ecological risk assessment. Recently, the RI confirmed the presence of PCBs at concentrations that warrant remediation in soils at Site 28. The Final RI was completed in August 2012 followed by the Final FS in November 2012. The 'Action' ROD was signed by EPA in April 2014. The remedial action work plan for excavation and first phase of offsite disposal of soil at Site 28 was completed in May 2014 by Tetra Tech, as the Remedial Action Contractor. Additional PCB delineation and sampling was performed in April, May, and October 2015 by CH2M. Tetra Tech is completed an additional phase of excavation and soil disposal as part of the remedial action in June 2016. An ESD and RACR were signed in September 2016 by the Navy and EPA. Site 28 is considered Response Complete.

Site No.	OU	Relative Risk	Desktop Evaluation	PA/SI	RI/FS	PRAP	ROD	RD	RA	LTM	IRA	Response Complete
29					2006	2007	2007					2007

Site 29—Carbon Tetrachloride Disposal Area

Site Location

Site 29 is located on the eastern side of Building 306 in the west-central portion of the station. Building 306 is on the northern side of Davis Road. Site 29 is currently covered by asphalt and concrete, and a fence and other security measures restrict site access.

History

In the late 1940s, waste oils and solvents from Buildings 305 and 306 were reportedly disposed on the ground surface. Carbon tetrachloride was reportedly disposed daily for a period of 2 to 3 years. Hydraulic fluid and motor oil mixed with JP-5 aviation fuel and gasoline were also reportedly disposed at this location.

Actions Performed

Site 29 was included in the IAS conducted at NAS Patuxent River in 1984. A confirmation study was recommended for Site 29 because of the potential for contaminants from the site to migrate via groundwater and surface water into Pond 1.

The NACIP Program confirmation study was conducted at Site 29 between 1985 and 1987. Analytes detected in downgradient wells were at or less than background concentrations. Elevated concentrations of metals, oil and grease, and SVOCs were detected in soil samples. Additional sampling was recommended for Site 29 to confirm there is no hazard to human health or the environment.

Site 29 was included in the RFA conducted at NAS Patuxent River in 1988-89. A lack of vegetative cover was observed in the vicinity of the site during the RFA site visit. Groundwater samples were collected from monitoring wells in February 1991 during IRI activities, and 2-butanone was detected in one of the wells.

Current Status

The hangars and airfield areas around Site 29 are in use. Based upon previous investigations, no current or future risk to human health or the environment is posed by Site 29. Fieldwork to complete the RI was performed in late 2005. The Final RI report was submitted to EPA and MDE in July 2007. The 'no action' ROD for Site 29 was signed by the Navy in September 2007. As a result, Site 29 has been closed and removed from the ER Program.

Site No.	OU	Relative Risk	Desktop Evaluation	PA/SI	RI/FS	PRAP	ROD	RD	RA	LTM	IRA	Response Complete
41		NA			2004	2005	2005					2005

Site 41–Fire Fighting Burn Pad

Site Location

Site 41 is located south of Fishing Point Landfill (Site 1) and west of Harpers Creek in the north-central portion of the station.

History

The site was used as a fire-fighting training facility beginning in 1952. This site consisted of an approximately 10foot diameter round pit enclosed by a concrete berm that was surrounded by an earthen berm. The earthen berm was enclosed by a 25 square-foot concrete berm. During training exercises, waste jet fuel was placed in the round pit and ignited. Following training exercises, the fire was extinguished using a mixture of "Purple K" and baking soda. Before 1972, a protein-based foam was used to extinguish the fire. A drain within the berm area transferred the mixture from inside the pit area to an oil-water separator and two waste holding tanks.

Two USTs at the site stored waste oil that was pumped approximately 100 feet to the burn pad and used as a source for the fire exercises. A third UST functioned as an oil water separator that collected excess fire-fighting water. These concrete tanks were decommissioned in 1992 by cleaning and breaking the tanks, and disposing of the debris on-site.

Actions Performed

Site 41 was included in the RFA conducted at NAS Patuxent River in 1988-89. During the RFA site visit, fuel staining was observed inside and outside the bermed area and in the area near the underground drain valve system.

In September 1990, subsurface soil samples were collected adjacent to the USTs. These samples were collected from 3 feet and 5 feet below grade and analyzed for petroleum hydrocarbons, which were detected. Water samples collected from the "fire burn pit" in December 1992 contained VOCs and SVOCs.

A site characterization study was performed in response to a Notice of Violation issued by MDE on January 25, 1993. Six monitoring wells were installed in the area where the underground tanks were removed. Non-aqueous phase petroleum product was discovered in one well, and a petroleum recovery system was installed in the well to recover the free product. Groundwater samples from two of the five other wells contained SVOCs. The well where the recovery system was installed at Site 41 no longer yields product.

An SSI was completed in 1999. No soil constituents exceeded the human health screening levels, and none of the VOCs detected in groundwater exceeded Federal MCLs. Concentrations of some constituents detected in groundwater exceeded risk-based concentrations. Site 41 was also managed under the MDE's Oil Control Program due to free-phase petroleum hydrocarbons previously detected in the subsurface as a result of former fire-fighting training activities. Additional site characterization was completed with respect to the petroleum hydrocarbons, and the site was closed under the Oil Control Program in 2005.

An RI/FS was also completed in 2005. A ROD for no further action was signed by EPA on September 26, 2005, as the site did not pose any unacceptable risk for unrestricted use. MDE issued a letter of concurrence for the ROD on September 23, 2005.

Current Status

No further action is required for Site 41. The site has been removed from the ER Program.

Site 46-Liquid Spill/Disposal Area

Site No.	OU	Relative Risk	Desktop Evaluation	PA/SI	RI/FS	PRAP	ROD	RD	RA	LTM	IRA	Response Complete
46		NA	2004		2004	2004	2004					2004

Site Location

Site 46 is located along Taxiway A, south of Site 6 in the northwestern quadrant of the station.

History

This area may have been used for liquid and/or solids disposal from 1957 until 1965.

Actions Performed

An RI/FS was completed in 2004. A 'No Further Action' ROD was signed by EPA on September 23, 2004, as the site did not pose any unacceptable risk for unrestricted use. MDE issued a letter of concurrence for the ROD on September 21, 2004.

Sites 1 and 12 OU-2 - Fishing Point Landfill and Landfill Behind the Rifle Range

Site No.	OU	Relative Risk	Desktop Evaluation	PA/SI	RI/FS	PRAP	ROD	RD	RA	LTM	IRA	Response Complete
1	OU-2	High				2005	2005	2006	2006- 2008			2008
12	OU-2	High			2004- 2005	2005	2005	2006	2006- 2008			2008

Site Location, History, and Actions Performed

Site descriptions for Sites 1 and 12 OU-2 are summarized in Sections 3.1.1 and 3.1.4 along with summaries for OU-1 for each site.

Appendix B Regulatory Correspondence

From:	<u>O"Brien, Jenna (she/her/hers)</u>
То:	Ledbetter, John; Steckler, David J CIV USN NAVFAC WASHINGTON DC (USA); Nader, Chyanne N CIV USN
	NAVFAC WASHINGTON DC (USA); Jenny Herman
Subject:	[EXTERNAL] RE: Pax Redline Site Management Plan 2023 Update
Date:	Tuesday, September 5, 2023 8:25:06 AM

Good morning everyone,

I have attached minor edits to the draft SMP.

Thanks for your patience and I hope you all had a good labor day weekend! Jenna

From: Ledbetter, John <John.Ledbetter1@jacobs.com>

Sent: Wednesday, August 23, 2023 8:32 AM

To: O'Brien, Jenna (she/her/hers) <OBrien.Jenna@epa.gov>; Steckler, David J CIV USN NAVFAC WASHINGTON DC (USA) <david.j.steckler.civ@us.navy.mil>; Nader, Chyanne N CIV USN NAVFAC WASHINGTON DC (USA) <chyanne.n.nader.civ@us.navy.mil>; jenny.herman@maryland.gov Subject: RE: Pax Redline Site Management Plan 2023 Update

Good morning Jenna,

No problem on the SMP. Comments on it this week or next would be fine.

So for sites 21, 23, and 34 we are planning to additional groundwater sampling (2 rounds per site) before we can revise the groundwater risk assessment and determine if no further action is needed or if any additional sampling or a groundwater remedy. We are working on the multi-site SAP now which does include Site 23 groundwater COCs and risk and we'll need EPA's comments on that as well to complete the SAP. Site 9 is also in this SAP. I would say these dates for the PRAPs and RODs are only placeholders but I am hoping we can get groundwater data and wrap up the RIs next year. Starting the PRAPs in 2025 will depend on the data and team decisions. Same goes for Site 55, we'll need to work out the path forward for the groundwater at that site.

Hope this helps. Thanks.

From: O'Brien, Jenna (she/her/hers) <<u>OBrien.Jenna@epa.gov</u>>
Sent: Wednesday, August 23, 2023 7:00 AM
To: Ledbetter, John <<u>John.Ledbetter1@jacobs.com</u>>; Steckler, David J CIV USN NAVFAC
WASHINGTON DC (USA) <<u>david.j.steckler.civ@us.navy.mil</u>>; Nader, Chyanne N CIV USN NAVFAC
WASHINGTON DC (USA) <<u>chyanne.n.nader.civ@us.navy.mil</u>>; Jenny Herman
<jenny.herman@maryland.gov>
Subject: [EXTERNAL] RE: Pax Redline Site Management Plan 2023 Update

Hi everyone,

Sorry I've been slow to review the updated SMP, I'm hoping to get it back to you by the end of this week. I'm also trying to update SEMS (EPA metrics tracker) at this time. I noticed in the attached table that it looks like we'll have PRAPs in 2025 and RODs in 2026 for sites 55, 34 (non-PFAS), 23, and 21. Do we have an idea of which of these might be prioritized over others if we can't get all four done in that time frame?

Thank you, Jenna

From: Ledbetter, John <<u>John.Ledbetter1@jacobs.com</u>>

Sent: Wednesday, July 5, 2023 5:30 PM

To: Steckler, David J CIV USN NAVFAC WASHINGTON DC (USA) <<u>david.j.steckler.civ@us.navy.mil</u>>; Nader, Chyanne N CIV USN NAVFAC WASHINGTON DC (USA) <<u>chyanne.n.nader.civ@us.navy.mil</u>>; jenny.herman@maryland.gov; O'Brien, Jenna (she/her/hers) <<u>OBrien.Jenna@epa.gov</u>> Subject: Pax Redline Site Management Plan 2023 Update

Good afternoon Pax Team,

Hope everyone had a nice 4th of July holiday. Attached for your review is the annual **Redline Draft Site Management Plan 2023 Update**, including Table 1 and the 6 associated figures. All of the changes made since the 2022 Update are in redline/track changes to make your review easier.

David – I did have a comment in there for you about congressional ER goals in Section 1.5. I didn't know if there was any update on this.

Please make any changes in <u>"track changes mode"</u> in the word document, as you deem necessary, or add into the report any comments or questions. Let me know if you have anything to add or ask.

Thank you!

John Ledbetter, P.G. | CH2M is now Jacobs | Senior Project Manager O:+1.703.376.5172 | M:+1.540.454.9039 | john.ledbetter1@jacobs.com

Upcoming Leave:

This email, including any attachments, is FOR OFFICIAL USE ONLY, and may contain pre-decisional or privacy sensitive information that requires protection from unauthorized disclosure. Do not disseminate this email, or its contents, to anyone who does not have an official need for access.

NOTICE - This communication may contain confidential and privileged information that is for the sole use of the intended recipient. Any viewing, copying or distribution of, or reliance on this message by unintended recipients is strictly prohibited. If you have received this message in error, please notify us immediately by replying to the message and deleting it from your computer.

NOTICE - This communication may contain confidential and privileged information that is for the sole use of the intended recipient. Any viewing, copying or distribution of, or reliance on this message by unintended recipients is strictly prohibited. If you have received this message in error, please notify us immediately by replying to the message and deleting it from your computer.

From:	<u>Jenny Herman -MDE-</u>
To:	Ledbetter, John
Cc:	Steckler, David J CIV USN NAVFAC WASHINGTON DC (USA)
Subject:	[EXTERNAL] Re: Pax Redline Site Management Plan 2023 Update
Date:	Tuesday, October 3, 2023 9:43:23 AM

I apologize. I thought I had responded previously, but I did not. I have no additional comments. The document can be finalized. Thanks, Jenny

On Tue, Oct 3, 2023 at 8:27 AM Ledbetter, John <<u>John.Ledbetter1@jacobs.com</u>> wrote:

Good morning Jenny,

Sorry to bug you about this but if you could let us know if you have any comments or edits to the 2023 SMP Update. We are looking to finalize it. You can make any edits or comments you might have in the redline version attached.

Thank you.

From: Ledbetter, John Sent: Tuesday, September 19, 2023 11:08 AM To: Jenny Herman <<u>jenny.herman@maryland.gov</u>> Cc: Steckler, David J CIV USN NAVFAC WASHINGTON DC (USA) <<u>david.j.steckler.civ@us.navy.mil</u>> Subject: RE: Pax Redline Site Management Plan 2023 Update

Hello Jenny,

Just wanted to check up on the redline Site Management Plan Update and if MDE had any changes or comments on it. See attached version from Jenna's review.

Thank you.

From: O'Brien, Jenna (she/her/hers) <<u>OBrien.Jenna@epa.gov</u>> Sent: Tuesday, September 5, 2023 8:24 AM To: Ledbetter, John <<u>John.Ledbetter1@jacobs.com</u>>; Steckler, David J CIV USN NAVFAC WASHINGTON DC (USA) <<u>david.j.steckler.civ@us.navy.mil</u>>; Nader, Chyanne N CIV USN NAVFAC WASHINGTON DC (USA) <<u>chyanne.n.nader.civ@us.navy.mil</u>>; Jenny Herman <<u>jenny.herman@maryland.gov</u>> Subject: [EXTERNAL] RE: Pax Redline Site Management Plan 2023 Update Good morning everyone,

I have attached minor edits to the draft SMP.

Thanks for your patience and I hope you all had a good labor day weekend!

Jenna

From: Ledbetter, John <<u>John.Ledbetter1@jacobs.com</u>> Sent: Wednesday, August 23, 2023 8:32 AM To: O'Brien, Jenna (she/her/hers) <<u>OBrien.Jenna@epa.gov</u>>; Steckler, David J CIV USN NAVFAC WASHINGTON DC (USA) <<u>david.j.steckler.civ@us.navy.mil</u>>; Nader, Chyanne N CIV USN NAVFAC WASHINGTON DC (USA) <<u>chyanne.n.nader.civ@us.navy.mil</u>>; jenny.herman@maryland.gov Subject: RE: Pax Redline Site Management Plan 2023 Update

Good morning Jenna,

No problem on the SMP. Comments on it this week or next would be fine.

So for sites 21, 23, and 34 we are planning to additional groundwater sampling (2 rounds per site) before we can revise the groundwater risk assessment and determine if no further action is needed or if any additional sampling or a groundwater remedy. We are working on the multi-site SAP now which does include Site 23 groundwater COCs and risk and we'll need EPA's comments on that as well to complete the SAP. Site 9 is also in this SAP. I would say these dates for the PRAPs and RODs are only placeholders but I am hoping we can get groundwater data and wrap up the RIs next year. Starting the PRAPs in 2025 will depend on the data and team decisions. Same goes for Site 55, we'll need to work out the path forward for the groundwater at that site.

Hope this helps. Thanks.

From: O'Brien, Jenna (she/her/hers) <<u>OBrien.Jenna@epa.gov</u>> Sent: Wednesday, August 23, 2023 7:00 AM To: Ledbetter, John <<u>John.Ledbetter1@jacobs.com</u>>; Steckler, David J CIV USN NAVFAC WASHINGTON DC (USA) <<u>david.j.steckler.civ@us.navy.mil</u>>; Nader, Chyanne N CIV USN NAVFAC WASHINGTON DC (USA) <<u>chyanne.n.nader.civ@us.navy.mil</u>>; Jenny Herman <<u>jenny.herman@maryland.gov</u>> **Subject:** [EXTERNAL] RE: Pax Redline Site Management Plan 2023 Update

Hi everyone,

Sorry I've been slow to review the updated SMP, I'm hoping to get it back to you by the end of this week. I'm also trying to update SEMS (EPA metrics tracker) at this time. I noticed in the attached table that it looks like we'll have PRAPs in 2025 and RODs in 2026 for sites 55, 34 (non-PFAS), 23, and 21. Do we have an idea of which of these might be prioritized over others if we can't get all four done in that time frame?

Thank you,

Jenna

From: Ledbetter, John <<u>John.Ledbetter1@jacobs.com</u>> Sent: Wednesday, July 5, 2023 5:30 PM To: Steckler, David J CIV USN NAVFAC WASHINGTON DC (USA) <<u>david.j.steckler.civ@us.navy.mil</u>>; Nader, Chyanne N CIV USN NAVFAC WASHINGTON DC (USA) <<u>chyanne.n.nader.civ@us.navy.mil</u>>; jenny.herman@maryland.gov; O'Brien, Jenna (she/her/hers) <<u>OBrien.Jenna@epa.gov</u>> Subject: Pax Redline Site Management Plan 2023 Update

Good afternoon Pax Team,

Hope everyone had a nice 4th of July holiday. Attached for your review is the annual **Redline Draft Site Management Plan 2023 Update**, including Table 1 and the 6 associated figures. All of the changes made since the 2022 Update are in redline/track changes to make your review easier.

David – I did have a comment in there for you about congressional ER goals in Section 1.5. I didn't know if there was any update on this.

Please make any changes in <u>"track changes mode</u>" in the word document, as you deem necessary, or add into the report any comments or questions. Let me know if you have anything to add or ask.

Thank you!

John Ledbetter, P.G. | CH2M is now Jacobs | Senior Project Manager O:+1.703.376.5172 | M:+1.540.454.9039 | john.ledbetter1@jacobs.com

Upcoming Leave:

This email, including any attachments, is FOR OFFICIAL USE ONLY, and may contain pre-decisional or privacy sensitive information that requires protection from unauthorized disclosure. Do not disseminate this email, or its contents, to anyone who does not have an official need for access.

NOTICE - This communication may contain confidential and privileged information that is for the sole use of the intended recipient. Any viewing, copying or distribution of, or reliance on this message by unintended recipients is strictly prohibited. If you have received this message in error, please notify us immediately by replying to the message and deleting it from your computer.

NOTICE - This communication may contain confidential and privileged information that is for the sole use of the intended recipient. Any viewing, copying or distribution of, or reliance on this message by unintended recipients is strictly prohibited. If you have received this message in error, please notify us immediately by replying to the message and deleting it from your computer.

NOTICE - This communication may contain confidential and privileged information that is for the sole use of the intended recipient. Any viewing, copying or distribution of, or reliance on this message by unintended recipients is strictly prohibited. If you have received this message in error, please notify us immediately by replying to the message and deleting it from your computer.

--

Jenny Herman Geologist Program Consultant Land and Materials Administration Land Restoration Program Maryland Department of the Environment 1800 Washington Boulevard, Suite 625 Baltimore, Maryland 21230